

Bicycle Wayfinding Plan Cannonball Path THIS PAGE INTENTIONALLY LEFT BLANK Dane County Bicycle Wayfinding Plan: Cannonball Path

## **Table of Contents**

|   | Corridor Overview                           |    |
|---|---------------------------------------------|----|
|   | Introduction                                | 2  |
|   | How to Use this Wayfinding Sign Plan        | 3  |
|   | How to read the Sign Assembly Detail Sheets | 4  |
| 2 | Fabrication and Installation Details        | 5  |
|   | Fabrication Specifications                  | 6  |
|   | Sign Dimensions                             | 6  |
|   | Post Style                                  | 8  |
|   | Roadway Installation                        | 8  |
|   | Shared-Use Path Installation                | 9  |
| 3 | Plan Maps                                   | 11 |
| 4 | Sign Assembly Detail Sheets                 | 17 |
| 5 | Sign Schedule                               | 77 |

#### **Produced by:**



THIS PAGE INTENTIONALLY LEFT BLANK



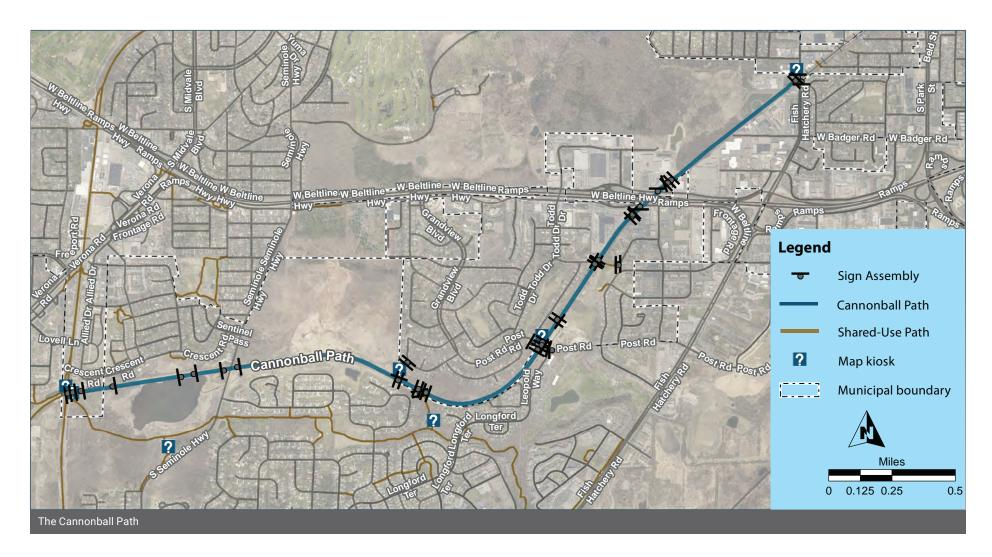
1: Corridor Overview

## **Corridor Overview**

The Cannonball Path is a shared-use path in a former railroad corridor. The path starts at the bicycle roundabout where the Military Ridge State Trail, the Badger State Trail, and the Southwest Path meet, travels northeast through Fitchburg,

and ends in south Madison at Fish Hatchery Road.

A bridge across the Beltline and an extension to Fish Hatchery Road in 2015 made the Cannonball a valuable bikeway connection. The City of Madison plans to extend the Cannonball path through Bowman Park to the Wingra Creek path in the future.



## How to Use this Wayfinding Sign Plan

This wayfinding sign plan was developed using the methodology and guidelines in the Dane County Bicycle Wayfinding Manual ("the Manual"). The Manual informed decisions about where to place sign assemblies and the destinations to include on signs. The Manual also provides detailed standards for sign design, fabrication, and installation.

This plan includes the following sections to help field crews with sign placement and installation:

#### Post Installation

Provides specifications on sign mounting standards and the proper hardware to be used. Some jurisdictions may have their own sign mounting standards that should be followed instead.

#### **Corridor overview maps**

Show the approximate locations of the sign assemblies along the entire Cannonball Path corridor. Sign assemblies are labeled by their Assembly ID number.

#### **Sign Assembly Detail Sheet**

Each Sign Assembly Detail Sheet displays the Assembly Identification code at the top, an image of the sign assembly as it should look mounted to the post, a map of the assembly location, and placement information. Most Detail Sheets also include a photo of the approximate location to aid in placement.

#### **Judgement Required**

This sign plan does not provide full engineering documents for each sign placement and installation. The sign placement locations in this guide were made using a combination of aerial satellite images, Google Street View, and field work. Therefore, the locations for each sign assembly are rough estimates.

For each sign assembly, the Sign Assembly Detail Sheet provides approximate distances for the sign assembly placement from both the nearest intersection and from the road or path on which the sign assembly is installed. The distances provided on the Sign Assembly Detail Sheet may point to a deep ditch, a location that blocks another sign, or a location that is blocked from view by overhanging branches. The field crew manager will need to use judgement to install the signs in a location where they are visible from the road or path.

## Common Terms Used in this Plan

#### **Sign Assembly**

A combination of one or more sign panels mounted to the same post and facing the same direction.

#### **Sign Placement**

The approximate location, on a path or street, where the sign assembly should be installed

#### **Sign Panel**

One single sign plate. Most of the wayfinding sign assemblies in this guide are have two or more sign panels.

#### **Post Installation**

The specific distance from the street,, sidewalk or path that the post should be embedded, and the height of the post that should be used.

#### **Sign Mounting**

The height and direction, and sign panel assembly order as mounted to the post

## How to Read the Sign Assembly Detail Sheets

The Sign Assembly Detail sheets are displayed in this plan in order of east to west, from the Bicycle Roundabout to Fish Hatchery Road. The Sign Assembly ID numbers do not have a particular order. They are only to be used to match the sign assembly on the plan maps, to the Assembly ID in the Detail Sheets.

- Maps in this Sign Plan display the approximate location of each sign assembly, the sign assembly ID number, and the orientation of the sign panel.
- The assembly symbols are rotated to show the direction the sign assembly is to face. The "post" symbol is shown behind the "panel" symbol.





2: Fabrication and Installation Details

## **Fabrication and Installation Details**

#### **Fabrication Specifications**

Signs shall be installed in accordance with each governing jurisdiction's standards and specification. For jurisdictions that don't have their own standard sign fabrication specifications, the Wisconsin Department of Transportation's (WisDOT) Standard Specifications for Signs may be used. They may be found at http://wisconsindot.gov/Pages/doing-bus/eng-consultants/cnslt-rsrces/rdwy/stndspec.aspx, under Part 6 – Incidental Construction, Section 637 Signing.

#### **Sign Dimensions**

#### Identification/Shared-Use Paths (I-SP)

- 18" tall x 24" wide
- Highway Gothic font with at least 2" capital letter height; 2.5" height is perferred. Use upper and lower case for text
- Shared-Use Paths should be identified with bicycle and pedestrian symbols




#### Identification/On-Street Routes (I-OS)

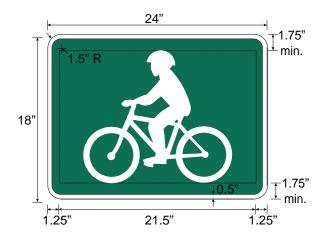
- 18" tall x 24" wide
- · Bicycle rider symbol only
- For "signature" named on-street routes, include the name of the route below the bicycle symbol in Highway Gothic font with at least 2" capital letter height. 2.5" height is preferred. Use upper and lower case for text.

#### Identification/Path Access (I-PA)

- 18" tall x 24" wide
- Highway Gothic font with at least 2" capital letter height; 2.5" height is preferred.
- "TO" is upper case, path name is upper and lower case
- Shows bicycle and pedestrian mode symbols and the name of the path





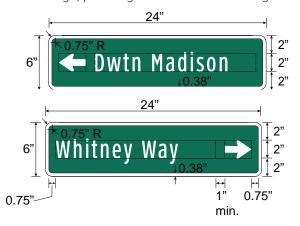


#### **Fingerboards**

- 6", 9", or 12" tall x 24" wide
- · Highway Gothic font with 2" capital letter height.
- Use upper and lower case for text
- Standard horizontal spacing between the main elements of a fingerboard (arows, text, symbols, and distance) is one inch (1"); the recommended minimum spacing is 3/4".

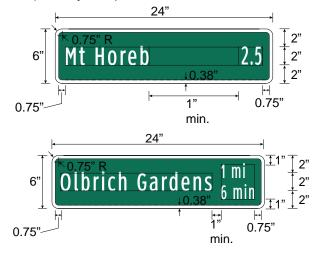
#### **Fingerboard Arrow Panel (FB-A)**

- · Shows destination name and directional arrows
- Place left and through arrows on the far left of the sign; place right arrows on the far right



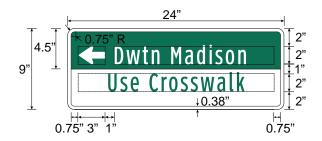
#### **Fingerboard Distance Panel (FB-D)**

Shows destination name and distance (and optionally, time)



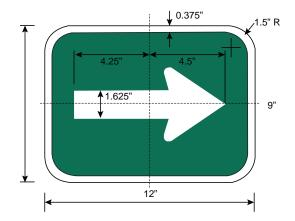
#### **Fingerboard Navigation Aid Panel (FB-NA)**

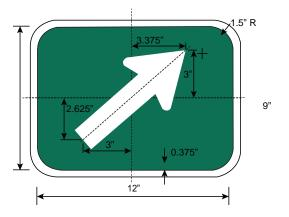
- Combines the FB-A or FB-D panels with supplementary information to help cyclists use preferred route
- Green text on white background
- Center text, except when accompanied by an arrow, in which case it should be justified to the opposite side of the arrow



#### **Arrow Plaques (AR)**

- 9" tall x 12" wide
- Any of the standard MUTCD directional arrow plates may be used





#### **Installation Details**

Signs and sign posts shall be installed according to the governing jurisdiction's standards and specifications. For jurisdictions that don't have their own standards, the following may be used.

#### Post style

Sign posts should allow signs to be mounted on all four sides. The following post styles are acceptable:

- 2" square perforated galvanized post
- 2 3/8" round galvanized post
- 4" square wood post (for parks and natural settings)

The length of the post and the depth of the embedment will depend upon the overall weight of the signs and the soil/pavement conditions.

#### **Roadway Installation**

Posts of 12' in height can usually accommodate an identification panel with two fingerboard panels.

Wayfinding assemblies should be installed on separate posts from existing signs, except where they do not conflict with the existing sign.

- Wayfinding assemblies may be placed above parking restriction signs.
- Wayfinding assemblies may be placed below Bike Lane signs.
- The post may need to be replaced with a longer post to maintain the 7' minimum vertical clearance.

#### **Urban Roadways**

#### **Vertical Clearance**

 Minimum of 7 feet from the ground to the bottom edge of the sign.

#### **Lateral Clearance**

- Minimum of 2 feet from face of the curb to the side edge of the sign (post should be installed at least 3 feet from the face of the curb).
- In dense commercial areas where existing posts are close to the curb: 1 foot from face of curb to edge of sign (post should be in-stalled at least 2 feet from face of curb).
- · Signs should not intrude into a sidewalk.

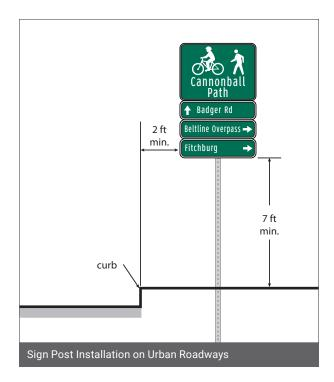
#### **Rural Roadways**

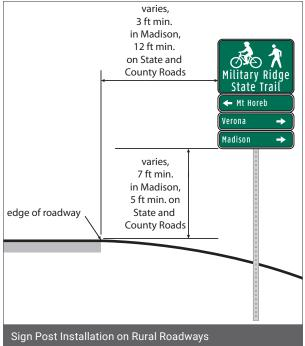
#### **Vertical Clearance**

- Municipal Streets: Refer to local jurisdiction standards.
- State and County Roads: Minimum of 5 feet from the pavement to the bottom edge of the sign.

#### **Lateral Clearance**

- Municipal Streets: Refer to local jurisdiction standards.
- State and County Roads: minimum of 12 feet from the edge of the travel lane to the edge of the sign.





## Shared-Use Path Installation

Posts of 10' in height can usually accommodate an identification panel with two fingerboard panels. This height will allow for the installation of supplementary signs while maintaining a minimum 4' height as measured from the height of the shared use path to the bottom edge of the bottom sign.

It is common on shared-use paths for two sign assemblies to be mounted on the same sign post. If signs are mounted perpendicularly using standard bolts, longer posts may be required. Alternatively, jurisdictions may consider the use of wing brackets to allow two or more signs to be mounted perpendicularly at the same height.



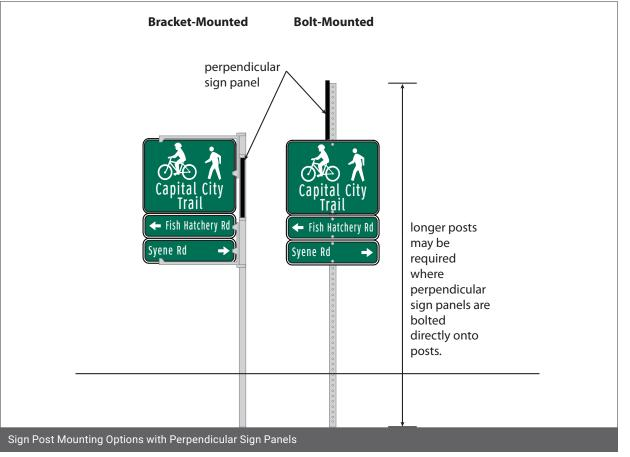
#### **Shared Use Paths**

#### **Vertical Clearance**

- Minimum of 4 feet from the height of the shared use path to the bottom edge of the sign.
- For signs placed overhead of shared-use paths, a minimum of 8 feet vertically over entire width of shared-use path.
- Mile Markers along shared-use paths should be installed so the bottom of the sign is 3 feet from the height of the shared-use path.

#### **Lateral Clearance**

- Preferred: 3 feet from the edge of the path to the side edge of the sign (post should be installed at least 4 feet from the edge of the path).
- Minimum: 2 feet from the pavement to the side edge of the sign (post should be installed at least 3 feet from the edge of the path).



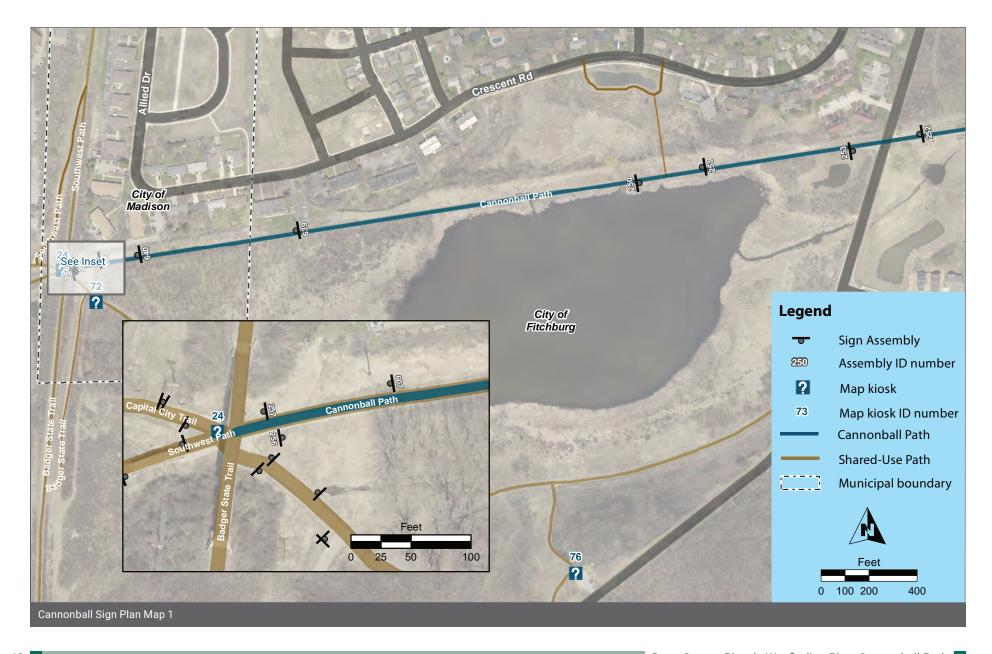
THIS PAGE INTENTIONALLY LEFT BLANK

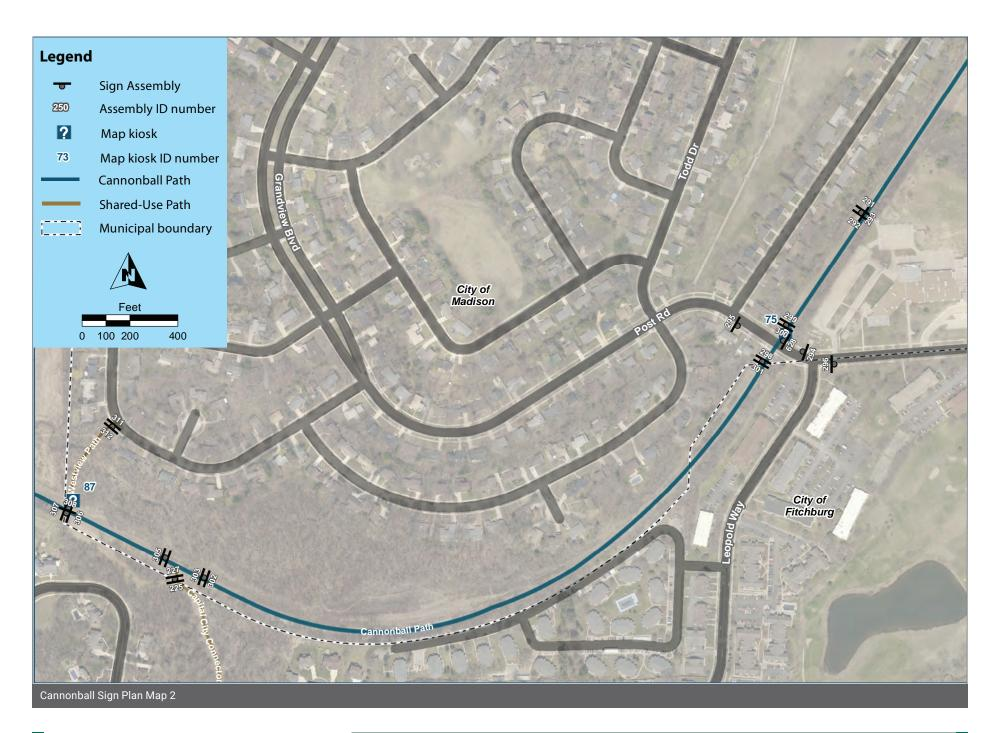


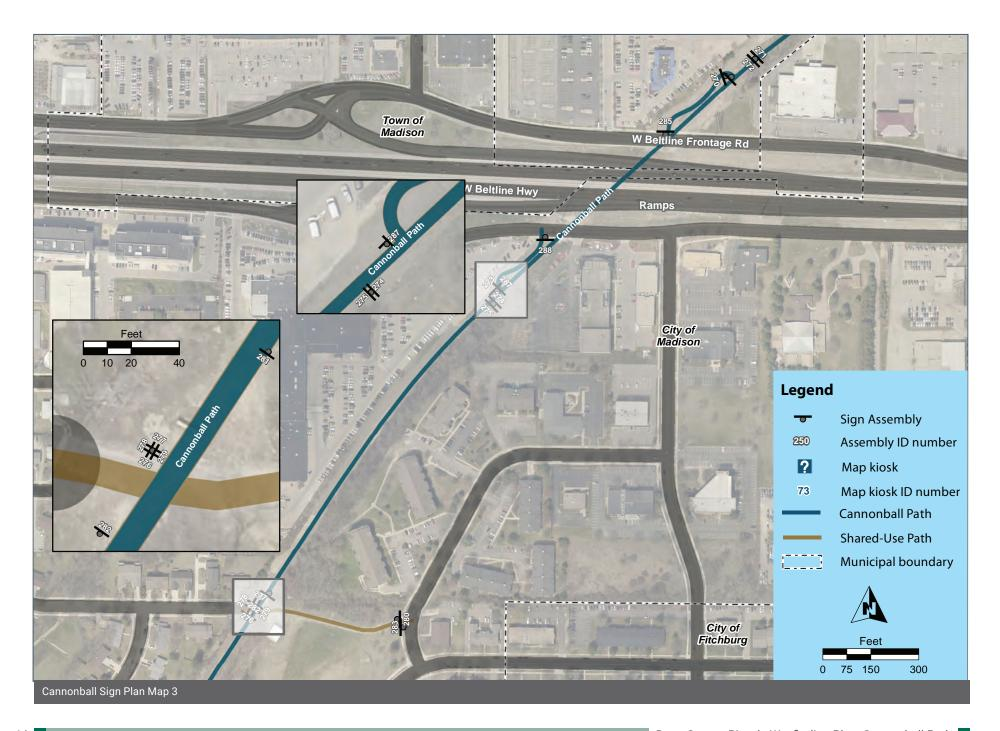
3: Plan Maps

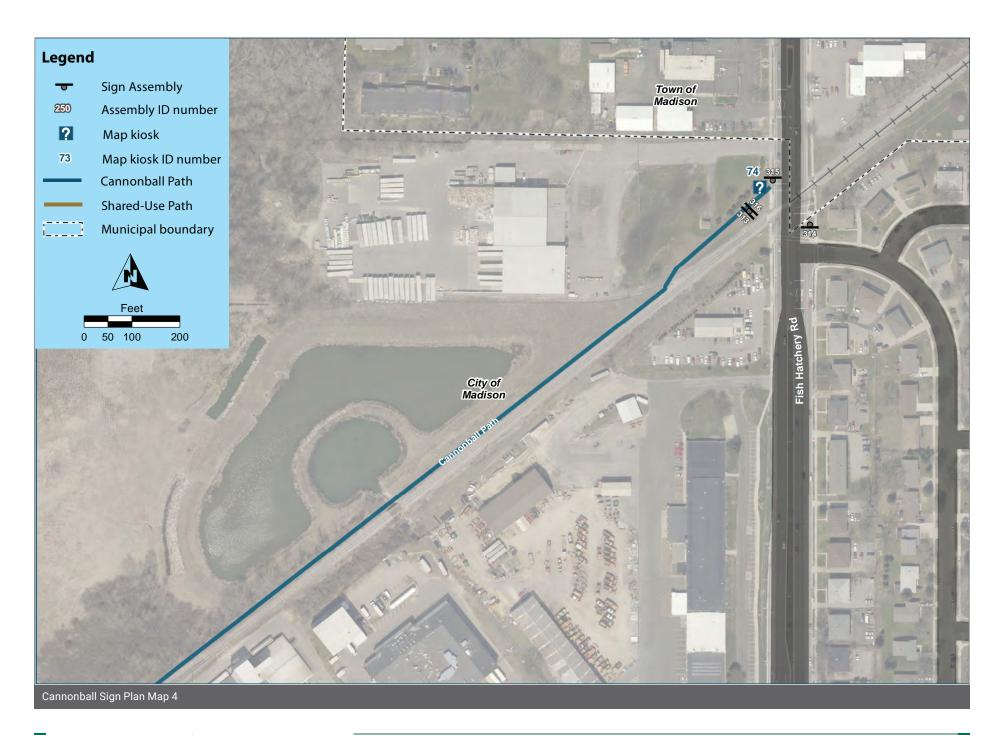
#### **Plan Maps**

The following 4 pages show the wayfinding sign plan for the entire Cannonball Path corridor. Sign Assemblies are labeled with their Assembly ID number. The symbols are rotated to show the direction the sign assembly should be facing, so that the "post" symbol is shown behind the sign "panel" symbol.









THIS PAGE INTENTIONALLY LEFT BLANK



4: Sign Assembly Detail Sheets

#### Kiosk ID: 24





#### Location

On Cannonball Path

At Bicycle Roundabout

#### **Installation Details**

**Kiosk Type** Map Kiosk, self registration

station

Jurisdiction Fitchburg

**Existing or Proposed** Existing

Other Amenities Bench

the function bench

Sign Facing East/West

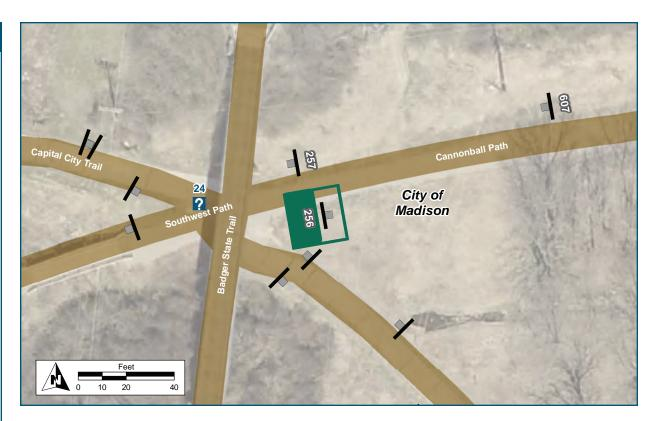
Distance off Pavement 0 ft

Distance from Intersection 0 ft

#### **Placement Notes**

No change to existing kiosk

## **Assembly ID: 256** Fitchburg Cannonball Path Trail Pass Not Required 0.6 mi Seminole Hwy 4 min Beltline 2.7 mi Overpass 16 min

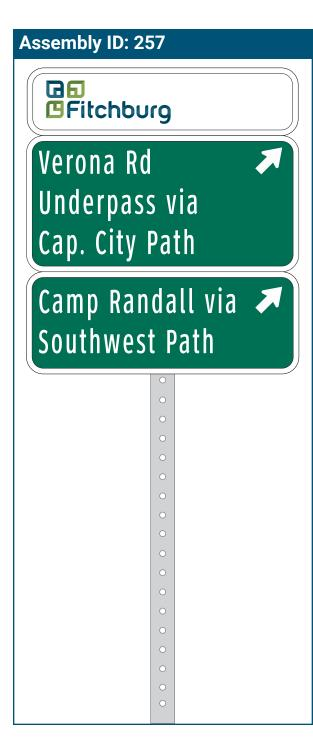


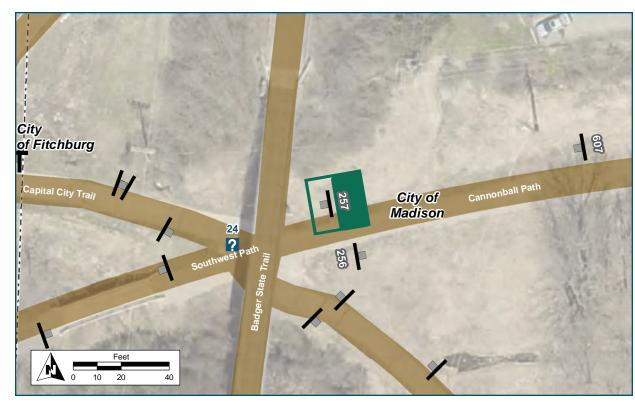
## On Cannonball Path At East of Bicycle Roundabout Installation Details Assembly Type Confirmation Jurisdiction Fitchburg Post Existing Other Assemblies None Sign Facing West Post Distance off Pavement 5 ft Distance from Intersection 10 ft east of bicycle roundabout

Replace existing assembly with proposed assembly.

**Placement Notes** 







| Location                                       | Cannonball Path                          |  |
|------------------------------------------------|------------------------------------------|--|
| At                                             |                                          |  |
|                                                | East of Bicycle Roundabout               |  |
| Installation Details                           |                                          |  |
| Assembly Type                                  | Decision                                 |  |
| Jurisdiction                                   | Fitchburg                                |  |
| Post                                           | Existing                                 |  |
| Other Assemblies                               | None                                     |  |
| Sign Facing                                    | East                                     |  |
| Post Distance off Pavement                     | 5 ft north of path                       |  |
| Distance from Intersection                     | About 5 ft East of Bicycle<br>Roundabout |  |
| Placement Notes                                |                                          |  |
| Replace Existing Assembly with Proposed Panels |                                          |  |



- **↑** Military Ridge Path 🚴 🛪
- Verona
- **↑** Badger Prairie Co Park 压燃 豪原





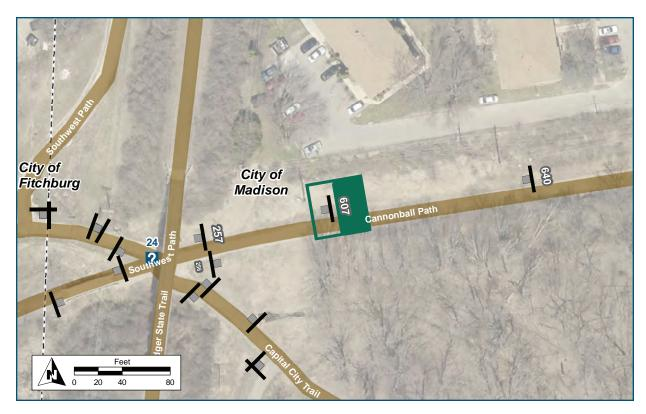












#### Location

On Cannonball Path

At East of Bicycle Roundabout

#### **Installation Details**

Assembly Type Decision

Jurisdiction Fitchburg

Post Existing

Other Assemblies None

Sign Facing West

Post Distance off Pavement 4 ft

Distance from Intersection About 100 ft E of roundabout

#### **Placement Notes**

Replace Existing Assembly with Proposed

Panels.





In 300 Feet

- Seminole Mtb
  Trails
- Belleville via
  Badger State Trl



#### Location

On Cannonball Path

At East of Bicycle Roundabout

#### **Installation Details**

Assembly Type Decision

Jurisdiction Fitchburg

Post New

Other Assemblies None

Sign Facing East

Post Distance off Pavement 5 ft north of path

 $\textbf{Distance from Intersection} \quad 300 \text{ ft East of Bicycle}$ 

Roundabout

#### **Placement Notes**



Dunn's Marsh 0.2 mi
Roundabout 1 min

Regional Path Connections



0

0

0

0

0

0



#### Location

On Cannonball Path

At East of Bicycle Roundabout

#### **Installation Details**

Assembly Type Confirmation

Jurisdiction Fitchburg

Post New

Other Assemblies None

Sign Facing West

Post Distance off Pavement 5 ft north of path

**Distance from Intersection** 900-1,000 ft East of Bicycle roundabout

Tourid

#### **Placement Notes**





- ↑ Seminole Hwy
- ♠ Beltline Overpass
- ← Crescent Rd



#### Location

On Cannonball Path

At West of Crescent Road Boardwalk

#### **Installation Details**

Assembly Type Existing Decision

Jurisdiction Fitchburg

Post Existing

Other Assemblies None

Sign Facing West

Post Distance off Pavement 4 ft

 $\textbf{Distance from Intersection} \quad \text{About 100 ft West of} \quad$ 

boardwalk

#### **Placement Notes**

Eventually Replace Existing Assembly with Proposed Assembly.





↑ Dunn's Marsh Bike Roundabout

Regional Path Connections

↑ Seminole Mtb
Trails 🔊

Crescent Rd





#### Location

On Cannonball Path

At East of Crescent Road Boardwalk

#### **Installation Details**

Assembly Type Existing Decision

Jurisdiction Fitchburg

Post Existing

Other Assemblies None

Sign Facing East

Post Distance off Pavement 4 ft North of Path

 $\textbf{Distance from Intersection} \quad \text{About 150 ft East of} \quad$ 

Boardwalk

#### **Placement Notes**

Eventually Replace Existing Assembly with Proposed Assembly



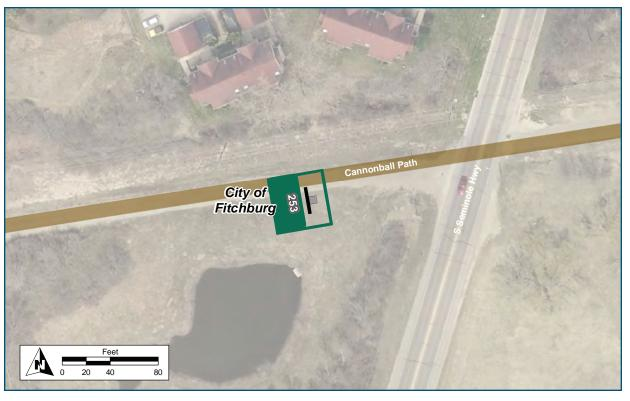


- Post Road
- Beltline Overpass
- ← UW Arboretum West Entrance

Dawley Bike Hub 👫 🄁 🕰







#### Location

On Cannonball Path

At West of Seminole Highway

#### **Installation Details**

Assembly Type Decision

Jurisdiction Fitchburg

Post Existing

Other Assemblies None

Sign Facing West

Post Distance off Pavement 5 ft from path

Distance from Intersection About 100 ft West of

Seminole Highway

#### **Placement Notes**

Eventually Replace Existing Assembly with Proposed

Assembly





- ♠ Dunn's Marsh Bike Roundabout
- ↑ Seminole Mtb Trails

UW Arboretum → West Entrance





## On Cannonball Path At East of Seminole Highway Installation Details Assembly Type Decision Jurisdiction Fitchburg Post Existing Other Assemblies None Sign Facing East Post Distance off Pavement 4 ft from path Distance from Intersection About 120 ft East of Seminole Highway Placement Notes

Eventually Replace Existing Assembly with Proposed

Assembly





## Madison



## **←** Westview Ln





#### Location

On Cannonball Path

At South of spur to Arboretum

#### **Installation Details**

Assembly Type Decision

Jurisdiction City of Madison

Post New 12 Foot Post

Other Assemblies Back to Back with #306,

Perpendicular to #308


Sign Facing West

Post Distance off Pavement 4 ft south of path

Distance from Intersection 0 ft

#### **Placement Notes**

Place on south side of intersection with trail spur



- ← Capital City
  Trail 🚴 🛪
- **←** Beltline Overpass

## Dunn's Marsh Bike Roundabout





#### Location

On Cannonball Path

At Arboretum Spur

#### **Installation Details**

Assembly Type Decision

Jurisdiction City of Madison

Post New 12 Foot Post

Other Assemblies Perpendicular with #306 and

#307

Sign Facing North

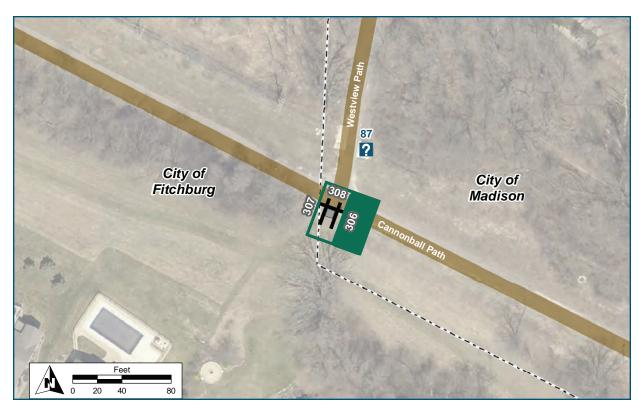
Post Distance off Pavement 4 ft south of path

Distance from Intersection 0 ft

#### **Placement Notes**

Place on south side of intersection with trail spur





# On Cannonball Path At Arboretum Spur Installation Details Assembly Type Decision Jurisdiction City of Madison Post New 12 Foot Post Other Assemblies Back to Back with #307, Perpendicular to #308 Sign Facing East Post Distance off Pavement 4 ft south of path Distance from Intersection 0 ft Placement Notes Place on south side of intersection with trail spur

#### Kiosk ID: 87

#### See Placement Notes



#### Location

On Cannonball Path

At Arboretum Spur

#### **Installation Details**

Kiosk Type Kiosk Map, rest area

Jurisdiction City of Madison

**Existing or Proposed** Existing

Other Amenities Bike racks, bench, water

fountain

Sign Facing South

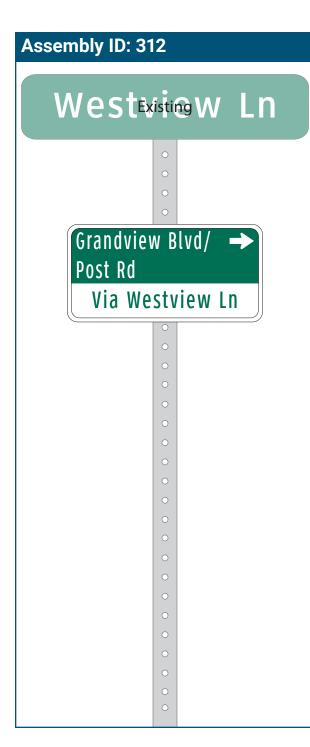
Distance off Pavement 20 ft north of path

Distance from Intersection 0 ft

#### **Placement Notes**

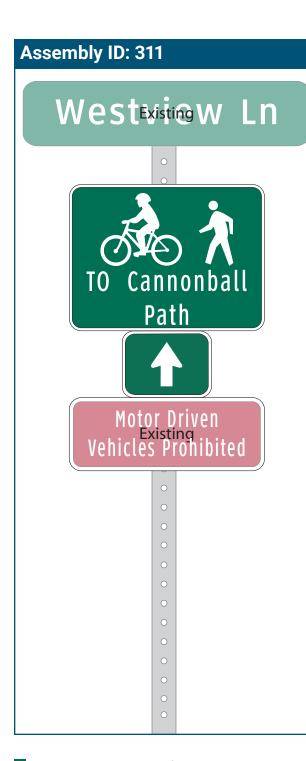
Map is difficult to read due to fogging and condensation.







# On Cannonball Spur At Westview Lane Installation Details Assembly Type Path Exit Jurisdiction City of Madison Post Existing Other Assemblies Back to Back with #311 Sign Facing Southeast Post Distance off Pavement Existing 2 ft Distance from Intersection Existing 2 ft from sidewalk Placement Notes Place under existing street name sign





### Location

On Cannonball Spur

At Westview Lane

### **Installation Details**

Assembly Type Path Access

Jurisdiction City of Madison

Post New

Other Assemblies Back to Back with #312


Sign Facing Northeast

Post Distance off Pavement Existing 2 ft

**Distance from Intersection** Existing 2 ft from sidewalk.

### **Placement Notes**

Place under existing street name sign, and above "MOTOR DRIVEN VEHICLES PROHIBITED" sign.









♠ Beltline Overpass

Capital City Trail 🚵 オ





### Location

On Cannonball Path

At West of Cap City Spur

### **Installation Details**

Assembly Type Decision

Jurisdiction City of Madison

Post New

Other Assemblies Back to Back with #304

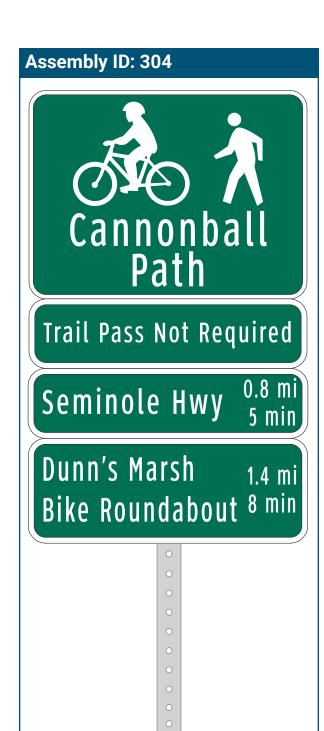
Sign Facing West

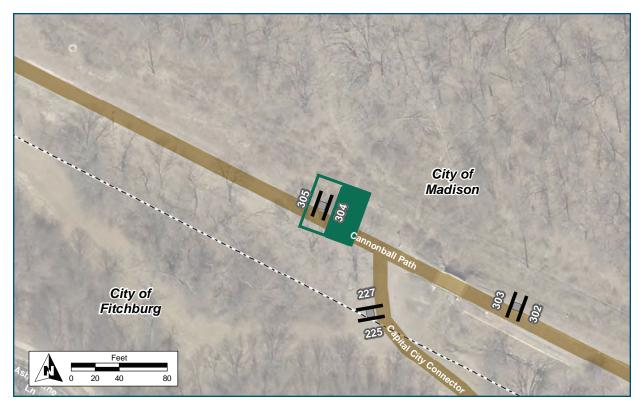
Post Distance off Pavement 4 ft

Distance from Intersection 60 ft

### **Placement Notes**

60 ft west of intersection with path





## On Cannonball Path At West of Cap City Spur Installation Details Assembly Type Confirmation Jurisdiction City of Madison Post Existing Other Assemblies Back to Back with #305 Sign Facing East Post Distance off Pavement 4 ft Distance from Intersection 60 ft west of path junction Placement Notes 60 ft west of intersection with path







### Location

On Capital City Connector

At South of Cannonball Path

### **Installation Details**

Assembly Type Path Access

Jurisdiction City of Madison

Post New

Other Assemblies Back to Back with #225

Sign Facing North

Post Distance off Pavement 4 ft

Distance from Intersection 40 ft south of junction with

Cannonball path



← Seminole Hwy

Post Rd



Beltline Overpass →

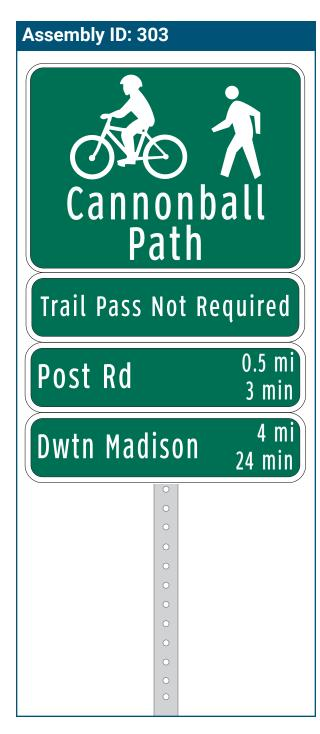
City of Madison

City of Fitchburg

Feet

O 20 40 80

### On Capital City Connector At South of Cannonball Path Installation Details Assembly Type Decision Jurisdiction City of Madison Post New Other Assemblies Back to Back with #227 Sign Facing South Post Distance off Pavement 4 ft Distance from Intersection 40 ft south of junction with Cannonball path Placement Notes







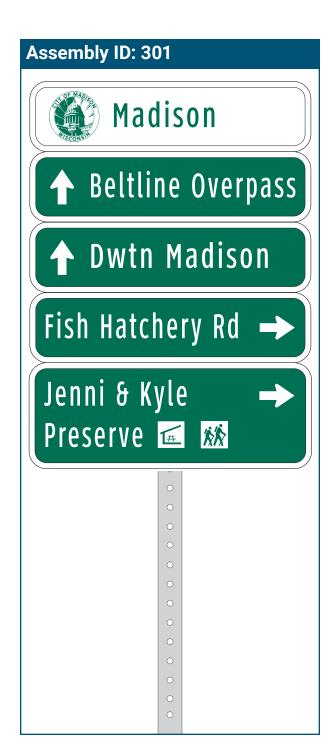


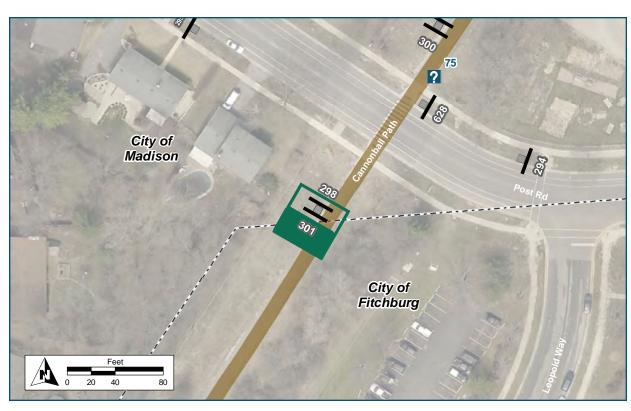
### **Madison**

- ↑ Dawley Bike Hub ♣ ♠
- ↑ Dunn's Marsh Bike Roundabout
- ← Capital City Trail 🚵 🛪



### On Cannonball Path At East of Cap City Spur Installation Details Assembly Type Decision Jurisdiction City of Madison Post New Other Assemblies Back to Back with #303 Sign Facing East Post Distance off Pavement 4 ft Distance from Intersection 100 ft east of path junction Placement Notes 100 ft east of path junction





| On                         | Cannonball Path        |
|----------------------------|------------------------|
| At                         | South of Post Road     |
| Installation Details       |                        |
| Assembly Type              | Decision               |
| Jurisdiction               | City of Madison        |
| Post                       | New                    |
| Other Assemblies           | Back to back with #298 |
| Sign Facing                | Southwest              |
| Post Distance off Pavement | 4 ft                   |
| Distance from Intersection | 50-60 ft from sidewalk |
| Placement Notes            |                        |
|                            |                        |

### Assembly ID: 298 Madison



Trail Pass Not Required

Capital City Trail 🚵 🋪

0.7 mi 4 min

Dunn's Marsh 2 mi Roundabout 12 min

0 0



### On Cannonball Path At South of Post Road Installation Details Assembly Type Confirmation Jurisdiction City of Madison Post New Other Assemblies Back to Back with #301 Sign Facing Northwest Post Distance off Pavement 4 ft Distance from Intersection 50-60 ft from sidewalk Placement Notes



- ↑ Fish Hatchery Rd
- ❤️ Cannonball <u>Path ふれ</u>
- ← Dwtn Madison



### Location

On Post Road

At West of Cannonball Path

### **Installation Details**

Assembly Type Decision

Jurisdiction City of Madison

Post New

Other Assemblies None

Sign Facing West


Post Distance off Pavement 4 ft from curb

 $\textbf{Distance from Intersection} \quad 170 \text{ ft west of path} \quad$ 

intersection

### **Placement Notes**

In advance of existing school crossing sign.

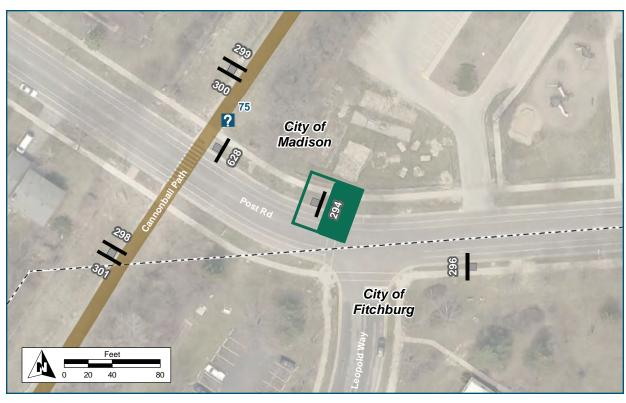




- **⇔** Cannonball Path 💰 🛪
- Dunn's Marsh Bike Roundabout

Dwtn Madison →





### Location

On Post Road

At Cannonball Path

### **Installation Details**

Assembly Type Decision

Jurisdiction City of Madison

Post New

Other Assemblies None


Sign Facing East

Post Distance off Pavement 4 ft from curb

Distance from Intersection 100 ft from Cannonball Path

### **Placement Notes**

Place 10 ft west of crosswalk ramp for Leopold way, in front of tree.





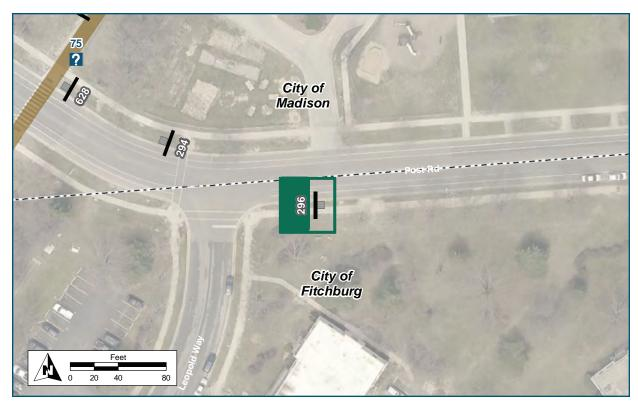
Fish Hatchery Road

0.5 mi 3 min

Jenni & Kyle 1.2 mi
Preserve 📧 🞊 7 min







### Location

On Post Road

At Cannonball Path

### **Installation Details**

Assembly Type Confirmation

Jurisdiction Fitchburg

Post Existing

Other Assemblies Pedestrian Crossing Sign

Sign Facing West

Post Distance off Pavement 4 ft from curb

Distance from Intersection 60 ft from Leopold Way

### **Placement Notes**

Place under existing BIKE LANE sign panel



See Photo and

**Placement Notes** 



### Location

On Post Road

At Cannonball Path

### **Installation Details**

Assembly Type Streetname

Jurisdiction Madison

Post Existing

Other Assemblies Bike/Ped Crossing Sign

Sign Facing West

Post Distance off Pavement 3 ft from curb

Distance from Intersection 5 ft from path

### **Placement Notes**

**Existing Assembly to Remain** 



### Kiosk ID: 75

See Photo and

**Placement Notes** 



### Location

On Cannonball Path

At North of Post Road

### **Installation Details**

Kiosk Type Map Kiosk

Jurisdiction City of Madison

**Existing or Proposed** Existing

Other Amenities None

Sign Facing West

Distance off Pavement 4 ft

Distance from Intersection 5 ft north of sidewalk

### **Placement Notes**

Existing Kiosk Map to Remain











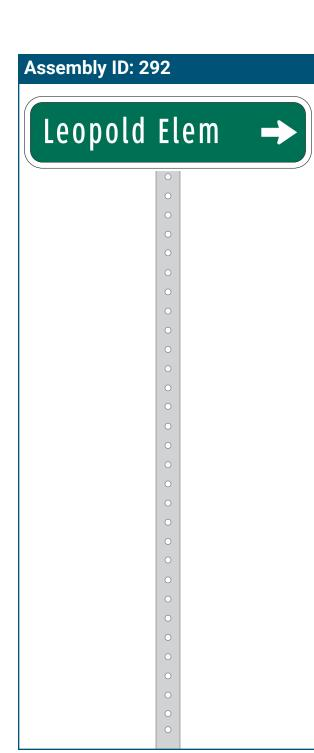
### Madison

- ↑ Capital City Trail 🚴 🛪
- ↑ Dunn's Marsh Bike Roundabout
- ← Fish Hatchery Rd
- ✓ Jenni & Kyle
  Preserve <a href="#">E</a> <a href="#">M</a>



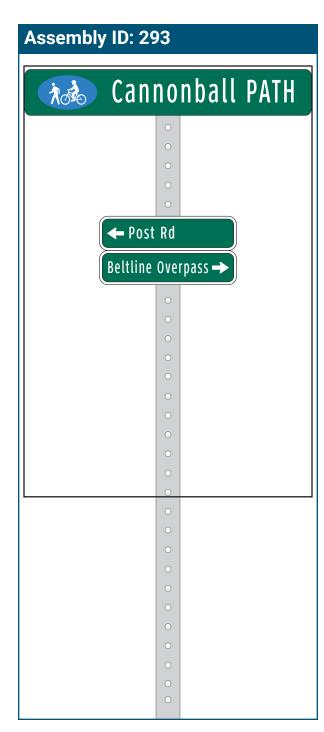


### On Cannonball Path At North of Post Road Installation Details Assembly Type Decision Jurisdiction City of Madison Post New Other Assemblies Back to Back with #300 Sign Facing Northwest Post Distance off Pavement 4 ft Distance from Intersection 50-60 ft from sidewalk Placement Notes



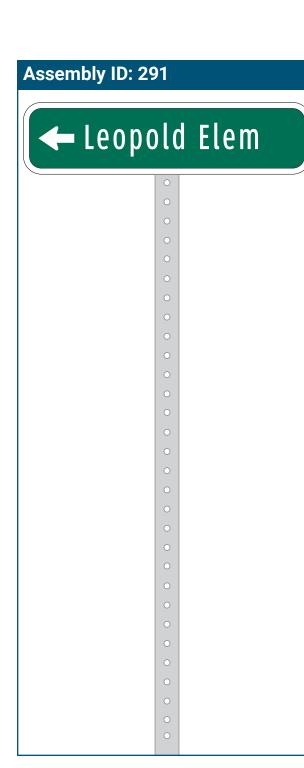


| Location                   |                                                    |
|----------------------------|----------------------------------------------------|
| On                         | Cannonball Path                                    |
| At                         | Leopold Elementary path                            |
| Installation Details       |                                                    |
| Assembly Type              | Decision                                           |
| Jurisdiction               | City of Madison                                    |
| Post                       | New                                                |
| Other Assemblies           | Back to Back with #291,<br>Perpendicular with #293 |
| Sign Facing                | Southwest                                          |
| Post Distance off Pavement | 4 ft west of path                                  |
| Distance from Intersection | 0 ft                                               |
| Placement Notes            |                                                    |
|                            |                                                    |
|                            |                                                    |





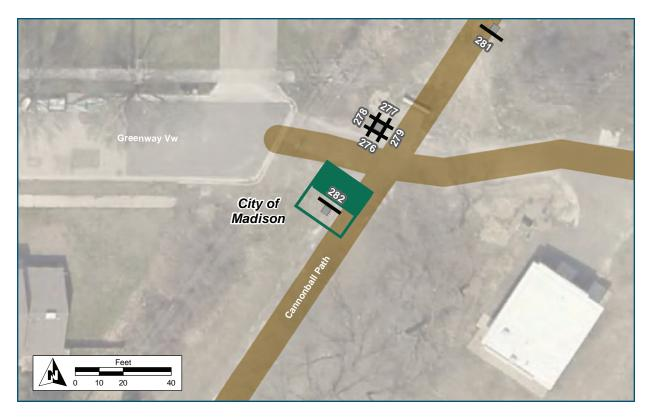
| On                         | Cannonball Path                  |
|----------------------------|----------------------------------|
| At                         | Leopold Elementary Path          |
| Installation Details       |                                  |
| Assembly Type              | Decision                         |
| Jurisdiction               | City of Madison                  |
| Post                       | New                              |
| Other Assemblies           | Perpendicular with #291 and #292 |
| Sign Facing                | Southeast                        |
| Post Distance off Pavement | 4 ft west of path                |
| Distance from Intersection | 0 ft                             |
| Placement Notes            |                                  |





| Location                   |                         |
|----------------------------|-------------------------|
| On                         | Cannonball Path         |
| At                         | Leopold Elementary path |
| Installation Details       |                         |
| Assembly Type              | Decision                |
| Jurisdiction               | City of Madison         |
| Post                       | New                     |
| Other Assemblies           | Back to Back with #292, |
|                            | Perpendicular with #293 |
| Sign Facing                | Northwest               |
| Post Distance off Pavement | 4 ft west of path       |
| Distance from Intersection | 0 ft                    |
| Placement Notes            |                         |
|                            |                         |

### See Placement Notes



### Location On Cannonball Path At South of Greenway View **Installation Details** Assembly Type Existing Etiquette Jurisdiction City of Madison Post Existing Other Assemblies None Sign Facing Northwest Post Distance off Pavement 4-5 ft Distance from Intersection 15-25 ft **Placement Notes Existing Assembly to Remain**



Dane County Bicycle Wayfinding Plan: Cannonball Path

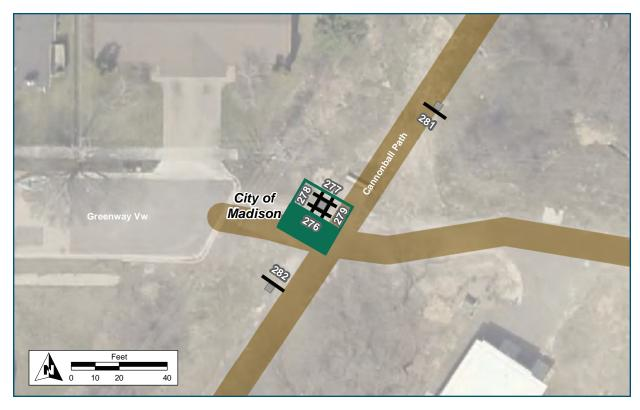


### Dwtn Madison

**←** Todd Dr
Via Greenway View

### Greenway Cross → Via Luann Lane





### Location

On Cannonball Path

At Greenway View

### **Installation Details**

Assembly Type Decision

Jurisdiction City of Madison

Post Existing Light Post

Other Assemblies Back to Back with #277,

Perpendicular to #278 and

#279

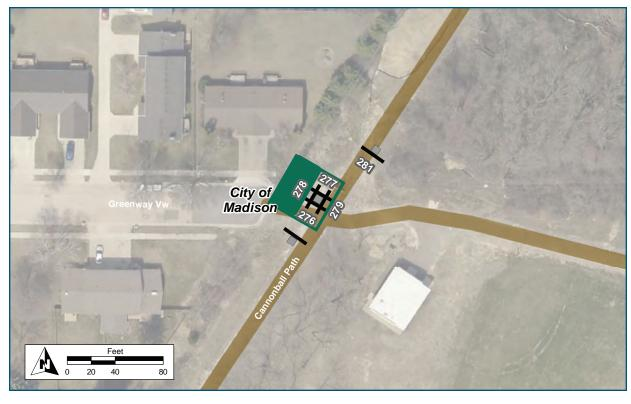
Sign Facing Southwest

Post Distance off Pavement 5-8 ft

Distance from Intersection 5-8 ft



### **Assembly ID: 278** Greenway Cross Via Luann Lane ← Dwtn Madison Fitchburg



### Location

On Cannonball Path

At Greenway View

### **Installation Details**

Assembly Type Decision

Jurisdiction City of Madison

Post Existing Light Post

Other Assemblies Back to Back with #279,

Perpendicular with #276 and

#277

Sign Facing West

Post Distance off Pavement 5-8 ft

Distance from Intersection 5-8 ft

### **Placement Notes**

Mount below existing Street Name Signs



Dane County Bicycle Wayfinding Plan: Cannonball Path



↑ Todd Dr Via Greenway View

**←** Fitchburg

Dwtn Madison





### Location

On Cannonball Path

At Greenway View

### Installation Details

Assembly Type Decision

Jurisdiction City of Madison

Post Existing Light Post

Other Assemblies Back to Back with #278,

Perpendicular with #276 and

#277

Sign Facing East

Post Distance off Pavement 5-8 ft from path

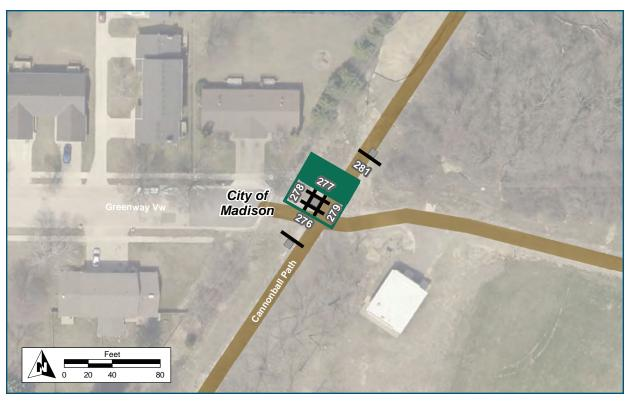
 $\textbf{Distance from Intersection} \quad 5\text{-8 ft from path junction}$ 





Greenway Cross Via Luann Lane

Todd Dr Via Greenway View



### Location

On Cannonball Path

At Greenway View

### **Installation Details**

Assembly Type Decision

Jurisdiction City of Madison

Post Existing Light Post

Other Assemblies Back to Back with #276,

Perpendicular with #278,

#279

Sign Facing Northwest

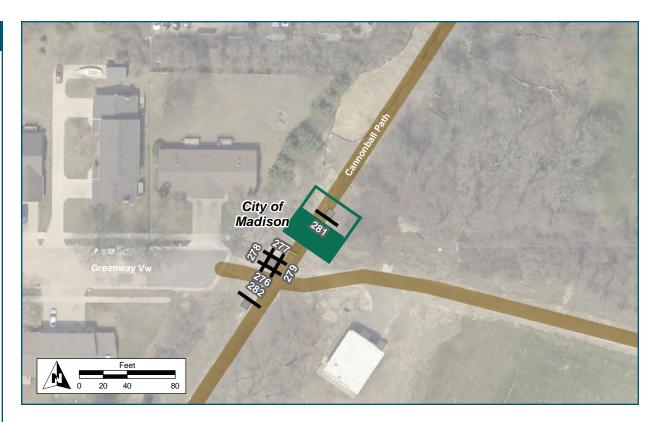
Post Distance off Pavement 5-8 ft

Distance from Intersection 5-8 ft



Dane County Bicycle Wayfinding Plan: Cannonball Path

### See Placement Notes

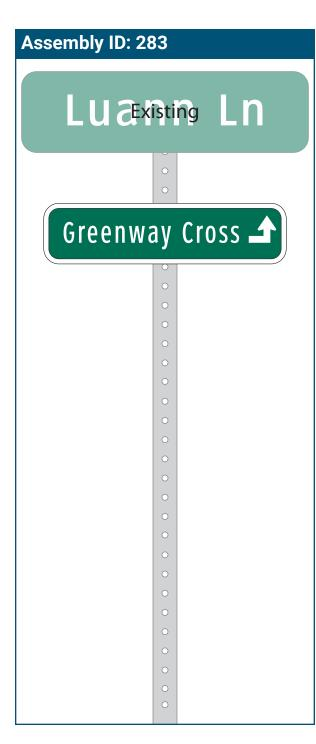


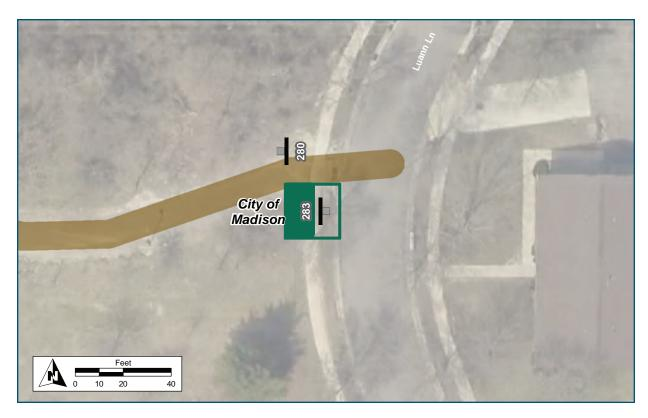
### On Cannonball Path At North of Greenway View Installation Details Assembly Type Existing Etiquette Jurisdiction City of Madison Post Existing Other Assemblies None Sign Facing Southwest Post Distance off Pavement 3-5 ft Distance from Intersection 50-70 ft Placement Notes

Remove allowed uses panel (says ordinary biking not

recommended)







### Location

On Luann Lane

At Leopold Park Path Spur

### **Installation Details**

Assembly Type Path Exit

Jurisdiction City of Madison

Post Existing

Other Assemblies Back to Back with "DO NOT

ENTER EXCEPT BIKES" sign

Sign Facing West

Post Distance off Pavement 4 ft from ramp

Distance from Intersection 3 ft from curbside

### **Placement Notes**

Place fingerboard sign on the back of "DO NOT ENTER EXCEPT BIKES" sign.



Dane County Bicycle Wayfinding Plan: Cannonball Path









### Location

On Leopold Park Path Spur

At Luann Lane

### **Installation Details**

Assembly Type Path Access

Jurisdiction City of Madison

Post New

Other Assemblies None

Sign Facing East

Post Distance off Pavement 4 ft from path

Distance from Intersection 10 ft from sidewalk



- ★ Fish Hatchery Rd
- ♠ Dwtn Madison
- **←** W Beltline Frontage Rd



### Location

On Cannonball Path

At South of Overpass

### **Installation Details**

Assembly Type Decision

Jurisdiction City of Madison

Post New

Other Assemblies Back to Back with #274

Sign Facing Southwest

Post Distance off Pavement 4 ft

Distance from Intersection 50-60 ft





Post Rd

0.6 mi 4 min

Capital City Trail 💰 🛪

1.4 mi 8 min

Dunn's Marsh 2.6 mi
Roundabout 16 min



### Location

On Cannonball Path

At South of Overpass

### **Installation Details**

Assembly Type Confirmation

Jurisdiction City of Madison

Post New

Other Assemblies Back to Back with #275

Sign Facing Northwest

Post Distance off Pavement 4 ft

**Distance from Intersection** 50-60 ft from path junction



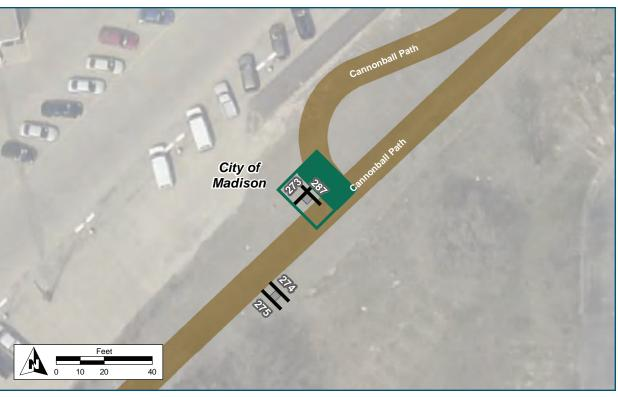




↑ Capital City Trail 🚴 🛪

### W Beltline Frontage Rd





### Location

On Cannonball Path

At South of Overpass

### **Installation Details**

Assembly Type Decision

Jurisdiction City of Madison

Post New

Other Assemblies Perpendicular to #273

Sign Facing Northeast

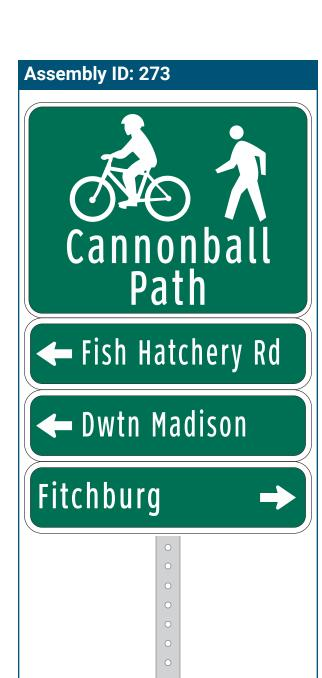
Post Distance off Pavement 4 ft from path

Distance from Intersection 4 ft from path junction

### **Placement Notes**

Place the post so that it will be visible to a bicyclist on the bridge, 100 ft from the sign.

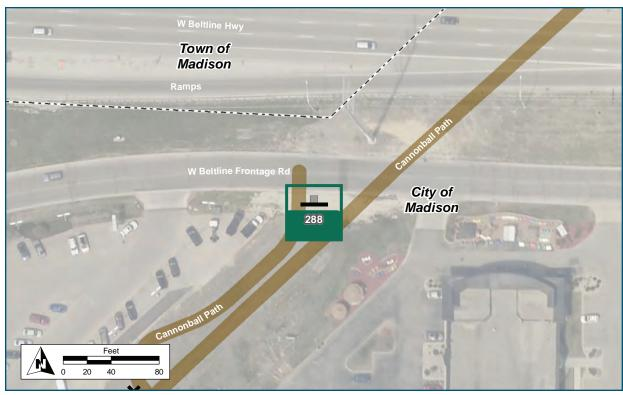






## On Cannonball Path At South of Overpass Installation Details Assembly Type Decision Jurisdiction City of Madison Post New Other Assemblies Perpendicular to #287 Sign Facing Northwest Post Distance off Pavement 4 ft from path Distance from Intersection 4 ft from path junction Placement Notes





### Location

On Cannonball Spur

At W Beltline Frontage Road

### **Installation Details**

Assembly Type Streetname

Jurisdiction City of Madison

Post Existing

Other Assemblies Yellow Pedestrian warning

panels


Sign Facing South

Post Distance off Pavement Existing post

Distance from Intersection Existing post

### **Placement Notes**

No change to existing sign assembly.





**←** W Beltline Frontage Rd





### Location

On Cannonball Path

At North of Overpass

### **Installation Details**

Assembly Type Decision

Jurisdiction City of Madison

Post New

Other Assemblies None

Sign Facing Southwest

..

Post Distance off Pavement 3 ft from Cannonball path

Distance from Intersection 4 ft from spur path

### **Placement Notes**

Place the post so that it will be visible to a bicyclist on the bridge, 100 feet from the sign.



← Dwtn Madison

Fitchburg



Capital City Trail 🚴 🛪





### Location

On Cannonball Spur

At Cannonball Overpass

### **Installation Details**

Assembly Type Decision

Jurisdiction City of Madison

Post New

Other Assemblies None

Sign Facing Southwest

Post Distance off Pavement 4 ft

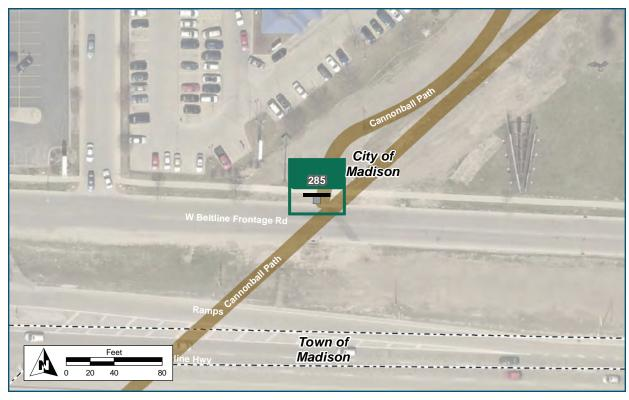
Distance from Intersection 30 ft

### **Placement Notes**

Place the post so it will be visible to a bicyclist riding up the path spur, 100 ft from the sign.



# **Assembly ID: 285** W Beltlin existing ntage Rd



### Location

On Cannonball Path

At W Beltline Frontage Road

### **Installation Details**

Assembly Type Path Exit

Jurisdiction City of Madison

Post Existing

Other Assemblies Perpendicular to yellow


diamond path crossing

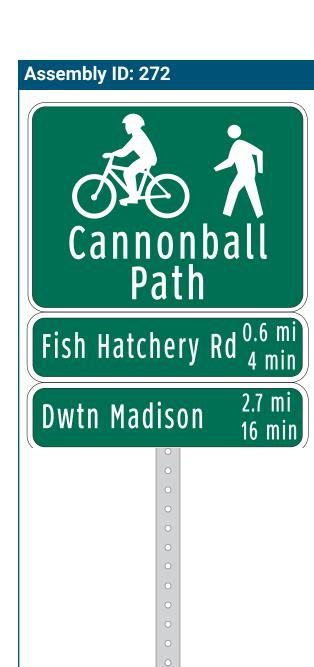
warning sign

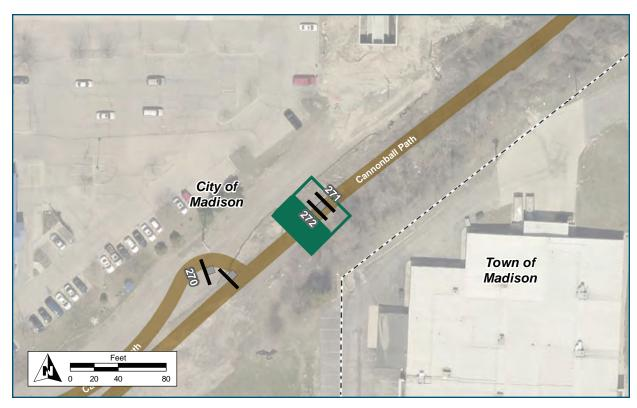
Sign Facing North

Post Distance off Pavement 4 ft from curb

Distance from Intersection 5 ft from ramp








## On Cannonball Path At North of Overpass Installation Details Assembly Type Confirmation Jurisdiction City of Madison Post New Other Assemblies Back to Back with #271 Sign Facing Southwest Post Distance off Pavement 4 ft Distance from Intersection 50 ft from path junction Placement Notes



# **Assembly ID: 271**

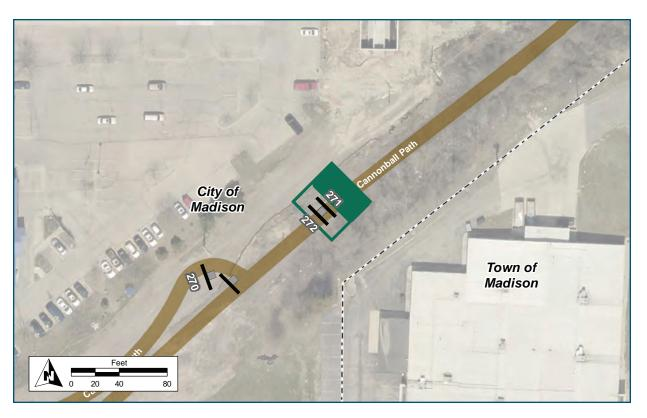


- ♠ Fitchburg
- ↑ Capital City Trail 🚴 🛪

# W Beltline Frontage Rd



000000000



### Location

On Cannonball Path

At North of Overpass

### **Installation Details**

Assembly Type Decision

Jurisdiction City of Madison

Post New

Other Assemblies Back to Back with #272


Sign Facing Northwest

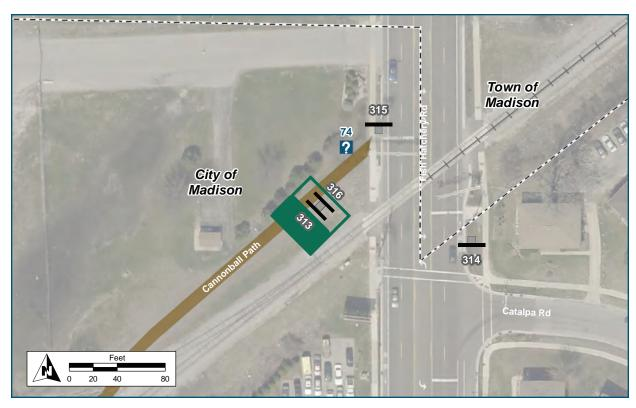
Post Distance off Pavement 4 ft

**Distance from Intersection** 50 ft from path junction

**Placement Notes** 

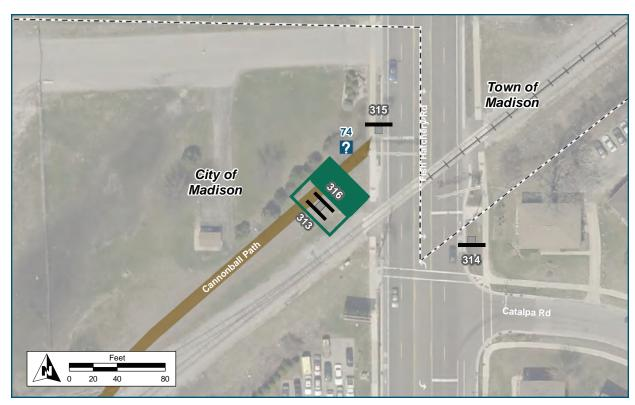






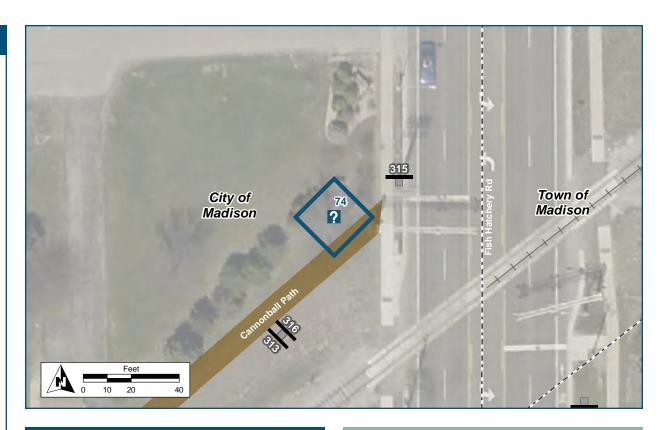
# Location On Cannonball Path At Fish Hatchery Road Installation Details Assembly Type Path Exit Jurisdiction City of Madison Post New Other Assemblies Back to Back with #316 Sign Facing Southwest Post Distance off Pavement 4 ft Distance from Intersection 40-50 ft from sidewalk Placement Notes







## Kiosk ID: 74



### Location

On Cannonball Path

At West of Fish Hatchery Road

### **Installation Details**

Kiosk Type Map Kiosk

Jurisdiction City of Madison

Existing or Proposed Proposed

Other Amenities None

Sign Facing South

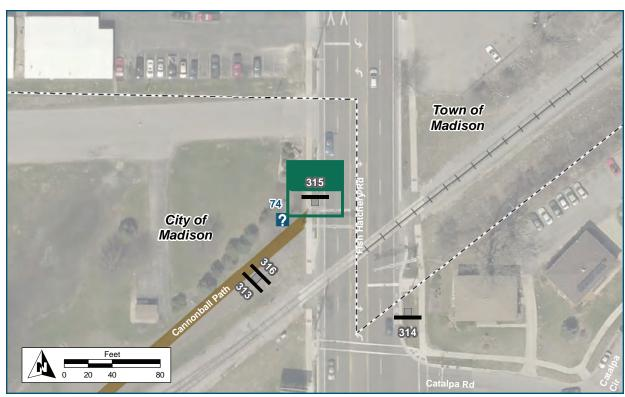
Distance off Pavement 5 ft

Distance from Intersection 10 ft west of sidewalk

### **Placement Notes**

Place Kiosk so that the map is oriented north and that viewers will also face north.





| Location                   |                                 |
|----------------------------|---------------------------------|
| On                         | Fish Hatchery Road              |
| At                         | South of Cannonball Path        |
| Installation Details       |                                 |
| Assembly Type              | Decision                        |
| Jurisdiction               | Dane County Highway             |
| Post                       | Existing Streetname             |
| Other Assemblies           | None                            |
| Sign Facing                | North                           |
| Post Distance off Pavement | 3 ft from curb                  |
| Distance from Intersection | 5 ft north of intersection with |
|                            | path                            |
| Placement Notes            |                                 |
|                            |                                 |

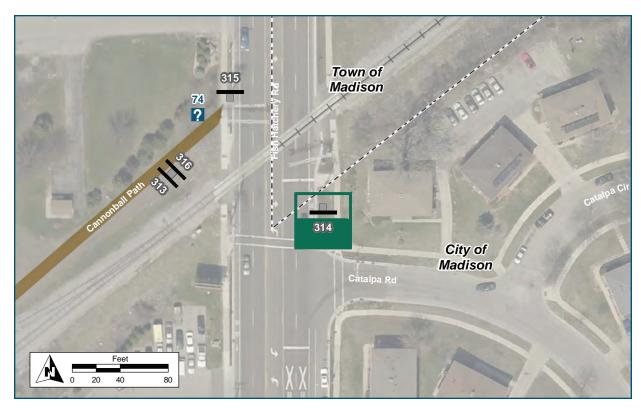


# **Assembly ID: 314**



- ↑ ♣ † Downtown Madison
- ← 🚵 🛪 Cannonball
  Path
- ◆ ॐ オ Beltline Overpass

000



### Location

On Fish Hatchery Road

At South of Cannonball Path

### **Installation Details**

Assembly Type Decision

Jurisdiction Dane County Highway

Post Existing

Other Assemblies Existing Bike Lane Panel

Sign Facing South

Post Distance off Pavement 5 ft from curb

**Distance from Intersection** 25-30 ft north of Catalpa Rd

intersection

### **Placement Notes**

Place wayfinding signs below Bike Lane sign.



THIS PAGE INTENTIONALLY LEFT BLANK

THIS PAGE INTENTIONALLY LEFT BLANK



5: Sign Schedule

# Sign Schedule

The following table below lists the planned sign assemblies in order of Assembly ID number.

| Assembly ID | On                    | At                      | Assembly Type | Jurisdiction | Post  | Panel 1 Type | Panel 1 Content                      |
|-------------|-----------------------|-------------------------|---------------|--------------|-------|--------------|--------------------------------------|
| 225         | Cap City<br>Connector | S of Cannonball         | Decision      | Madison      | New   | I-SP         | Cannonball Path                      |
| 227         | Cap City<br>Connector | S of Cannonball         | Path Access   | Madison      | New   | I-PA         | TO Capital City Trail                |
| 250         | Cannonball Path       | Crescent Rd boardwal    | Decision      | Fitchburg    | Exist | FB LOGO      | Fitchburg + logo                     |
| 251         | Cannonball            | Crescent Rd boardwal    | Decision      | Fitchburg    | Exist | FB LOGO      | Fitchburg + logo                     |
| 252         | Cannonball            | Seminole Hwy            | Decision      | Fitchburg    | Exist | FB LOGO      | Fitchburg + logo                     |
| 253         | Cannonball            | Seminole Hwy            | Decision      | Fitchburg    | Exist | FB LOGO      | Fitchburg + logo                     |
| 256         | Cannonball            | E of Bicycle roundabout | Confirmation  | Fitchburg    | Exist | FB LOGO      | Fitchburg + logo                     |
| 257         | Cannonball            | Bicycle Roundabout      | Roundabout    | Fitchburg    | Exist | FB LOGO      | Fitchburg + logo                     |
| 270         | Cannonball spur       | Cannonball overpass     | Decision      | Madison      | New   | I-SP         | Cannonball Path                      |
| 271         | Cannonball            | N of Overpass           | Decision      | Madison      | New   | I-SP         | Cannonball Path                      |
| 272         | Cannonball            | N of Overpass           | Confirmation  | Madison      | New   | I-SP         | Cannonball Path                      |
| 273         | Cannonball spur       | S of overpass           | Decision      | Madison      | New   | I-SP         | Cannonball Path                      |
| 274         | Cannonball            | South of Overpass       | Confirmation  | Madison      | New   | I-SP         | Cannonball Path                      |
| 275         | Cannonball            | South of Overpass       | Decision      | Madison      | New   | FB-A         | Fish Hatchery Rd +<br>straight arrow |
| 276         | Cannonball            | Greenway View           | Decision      | Madison      | Exist | FB-A         | Dwtn Madison + straight<br>arrow     |
| 277         | Cannonball            | Greenway View           | Decision      | Madison      | Exist | FB-A         | Fitchburg + straight<br>arrow        |

| Panel 2 Type | Panel 2 Content                                                        | Panel 3 Type | Panel 3 Content                                                 | Panel 4 Type | Panel 4 Content                                          | Panel 5 Type | Panel 5 Content                             |
|--------------|------------------------------------------------------------------------|--------------|-----------------------------------------------------------------|--------------|----------------------------------------------------------|--------------|---------------------------------------------|
| FB-A         | Seminole Hwy + left<br>arrow                                           | FB-A         | Post Rd + right arrow                                           | FB-A         | Beltline Overpass + right<br>arrow                       |              |                                             |
| AR           | Straight arrow                                                         |              |                                                                 |              |                                                          |              |                                             |
| FB-A         | Seminole Hwy + straight arrow                                          | FB-A         | Beltline Overpass + straight arrow                              | FB-A         | Crescent Rd + left arrow                                 |              |                                             |
| FB-A         | Dunn's Marsh Bike<br>Roundabout + straight<br>arrow                    | FB-NA        | Regional Path<br>Connections                                    | FB-A         | Seminole Mtb trails + icon+ straight arrow               | FB-A         | Cresent Rd + right arrow                    |
| FB-A         | Dunn's Marsh Bike<br>Roundabout + straight<br>arrow                    | FB-A         | Seminole Mtb Trails + icon + straight arrow                     | FB-A         | Dawley Bike Hub + left<br>arrow + icons                  | Exist FB-A   | UW Arboretum West<br>Entrance + right arrow |
| FB-A         | Post Rd + straight arrow                                               | FB-A         | Beltline overpass +<br>straight arrow                           | FB-A         | UW Arboretum West<br>Entrance + left arrow               | FB-A         | Dawley Bike Hub + right<br>arrow + icons    |
| I-SP         | Cannonball Path + bike/<br>ped                                         | FB-NA        | Trail Pass Not Required                                         | FB-D         | Seminole Hwy 0.6                                         | FB-D         | Beltline Overpass 2.7                       |
| FB-A         | Verona Rd Underpass<br>via Cap. City Path +<br>diagonal up right arrow | FB-A         | Camp Randall via<br>Southwest Path +<br>diagonal up right arrow |              |                                                          |              |                                             |
| FB-A         | Dwtn Madison + left<br>arrow                                           | FB-A         | Fitchburg + right arrow                                         | FB-A         | Capital City Trail + right arrow                         |              |                                             |
| FB-A         | Fitchburg + straight<br>arrow                                          | FB-A         | Capital City Trail +<br>straight arrow                          | FB-A         | W Beltline Frontage Rd + right arrow                     |              |                                             |
| FB-D         | Fish Hatchery Rd 0.6 mi                                                | FB-D         | Dwtn Madison 2.7 mi                                             |              |                                                          |              |                                             |
| FB-A         | Fish Hatchery Rd + left<br>arrow                                       | FB-A         | Dwtn Madison + left<br>arrow                                    | FB-A         | Fitchburg + right arrow                                  |              |                                             |
| FB-d         | Post Rd 0.6 mi                                                         | FB-D         | Capital City Trail +bike/<br>ped 1.4 mi                         | FB-D         | Dunn's Marsh Bike<br>Roundabout 2.6 mi                   |              |                                             |
| FB-A         | Dwtn Madison + straight<br>arrow                                       | FB-A         | W Beltline Frontage Rd +<br>left arrow                          |              |                                                          |              |                                             |
| FB-A         | Todd Dr + left arrow +<br>FB-NA: "Via Greenway<br>View"                | FB-A         | Greenway Cross + right<br>arrow                                 | FB-NA        | Via Luann Lane                                           |              |                                             |
| FB-A         | Greenway Cross + left<br>arrow                                         | FB-NA        | Via Luann Lane                                                  | FB-A         | Todd Dr + right arrow +<br>FB-NA: "Via Greenway<br>View" |              |                                             |

| Assembly ID | On                      | At                   | Assembly Type | Jurisdiction | Post     | Panel 1 Type        | Panel 1 Content                                        |
|-------------|-------------------------|----------------------|---------------|--------------|----------|---------------------|--------------------------------------------------------|
| 278         | Cannonball              | Greenway View        | Decision      | Madison      | Exist    | FB-A                | Greenway Cross +<br>straight + FB-NA "Via<br>Luann Ln" |
| 279         | Cannonball              | Greenway View        | Decision      | Madison      | Exist    | I-SP                | Cannonball Path                                        |
| 280         | Leopold Pk path<br>spur | Luann Ln             | Path Access   | Madison      | New      | I-PA                | TO Cannonball Path                                     |
| 281         | Cannonball              | N of Greenway View   | Etiquette     | Madison      | Exist    | Exist etiquette     | Path etiquette in English                              |
| 282         | Cannonball              | S of Greenway View   | Etiquette     | Madison      | Exist    | Exist Etiquette     | Path etiquette in English                              |
| 283         | Luann Ln                | Leopold Pk path spur | Path Exit     | Madison      | Exist    | Existing StreetName | Luann Ln                                               |
| 285         | Cannonball spur         | W Beltline frontage  | Streetname    | Madison      | Exist    | StreetName          | W Beltline Frontage Rd                                 |
| 286         | Cannonball path         | spur to Frontage Rd  | Decision      | Madison      | New      | FB-A                | Fish Hatchery Rd +<br>straight arrow                   |
| 287         | Cannonball              | S of overpass        | Decision      | Madison      | New      | FB-A                | Post Rd + straight arrow                               |
| 288         | Cannonball Spur         | W Beltline Frontage  | Streetname    | Madison      | Exist    | Exist Streetname    | W Beltline Frontage                                    |
| 291         | Cannonball              | Leopold Elementary   | Decision      | Madison      | New      | FB-A                | Leopold Elem + left<br>arrow                           |
| 292         | Cannonball              | Leopold Elementary   | Decision      | Madison      | New      | FB-A                | Leopold Elem + right<br>arrow                          |
| 293         | Cannonball              | Leopold Elementary   | Decision      | Madison      | New      | Streetname          | Cannonball PATH                                        |
| 294         | Post Rd                 | E of Cannonball      | Decision      | Madison      | New      | I-UN                | BIKE ROUTE                                             |
| 295         | Post Rd                 | W of Cannonball      | Decision      | Madison      | New      | I-UN                | BIKE ROUTE                                             |
| 296         | Post Rd                 | E of Cannonball      | Confirmation  | Fitchburg    | Existing | Existing Bike Lane  | Existing Bike Lane                                     |
| 298         | Cannonball              | S of Post Rd         | Confirmation  | Madison      | New      | FB LOGO             | Madison + logo                                         |
| 299         | Cannonball              | N of Post Rd         | Decision      | Madison      | New      | FB LOGO             | Madison + logo                                         |
| 300         | Cannonball              | N of Post Rd         | Confirmation  | Madison      | New      | FB LOGO             | Madison + logo                                         |

| Panel 2 Type     | Panel 2 Content                                    | Panel 3 Type | Panel 3 Content                                     | Panel 4 Type | Panel 4 Content                          | Panel 5 Type | Panel 5 Content                                         |
|------------------|----------------------------------------------------|--------------|-----------------------------------------------------|--------------|------------------------------------------|--------------|---------------------------------------------------------|
| FB-A             | Dwtn Madison + left<br>arrow                       | FB-A         | Fitchburg + right arrow                             |              |                                          |              |                                                         |
| FB-A             | Todd Dr + straight + FB-<br>NA "Via Greenway View" | FB-A         | Fitchburg + left arrow                              | FB-A         | Dwtn Madison + right<br>arrow            |              |                                                         |
| AR               | Straight Arrow                                     |              |                                                     |              |                                          |              |                                                         |
| Exist etiquette  | Path etiquette in<br>Spanish                       | Exist rule   | Allowed uses (incorrect)                            |              |                                          |              |                                                         |
| Exist etiquette  | Path etiquette in<br>Spanish                       | Exist rule   | Existing allowed uses                               |              |                                          |              |                                                         |
| FB-A             | Greenway Cross + right-<br>then-left arrow         |              |                                                     |              |                                          |              |                                                         |
|                  |                                                    |              |                                                     |              |                                          |              |                                                         |
| FB-A             | W Beltline Frontage Rd+<br>left arrow              |              |                                                     |              |                                          |              |                                                         |
| FB-A             | Fitchburg + straight<br>arrow                      | FB-A         | Capital City Trail + bike/<br>ped + straight arrow  | FB-A         | W Beltline Frontage Rd + right arrow     |              |                                                         |
| Exist Streetname | Cannonball PATH                                    |              |                                                     |              |                                          |              |                                                         |
|                  |                                                    |              |                                                     |              |                                          |              |                                                         |
|                  |                                                    |              |                                                     |              |                                          |              |                                                         |
| FB-A             | Post Rd + left arrow                               | FB-A         | Beltline overpass + right<br>arrow                  |              |                                          |              |                                                         |
| FB-A             | Cannonball Path + right<br>& left arrow            | FB-A         | Dunn's Marsh Bicycle<br>Roundabout + left arrow     | FB-A         | Dwtn Madison + right<br>arrow            |              |                                                         |
| FB-A             | Fish Hatchery Rd +<br>straight arrow               | FB-A         | Cannonball Path + bike/<br>ped _+ left&right arrow  | FB-A         | Dwtn Madison + left<br>arrow             |              |                                                         |
| FB-D             | Fish Hatchery Rd 0.5 mi                            | FB-D         | Jenni & Kyle Preserve +<br>shelter, hiking 1.2 mi   |              |                                          |              |                                                         |
| I-SP             | Cannonball Path                                    | Fee          | Trail Pass Not Required                             | FB-D         | Capital City Trail + bike/<br>ped 0.7 mi | FB-D         | Dunn's Marsh Bike<br>Roundabout 2.0 mi                  |
| FB-A             | Capital City Trail +<br>straight arrow             | FB-A         | Dunn's Marsh Bike<br>Roundabout + straight<br>arrow | FB-A         | Fish Hatchery Rd + left<br>arrow         | FB-A         | Jenni & Kyle Preserve<br>+shelter hiking+ left<br>arrow |
| I-SP             | Cannonball Path                                    | FEE          | Trail Pass Not Required                             | FB-D         | Beltline overpass 0.7 mi                 | FB-D         | Dwtn Madison 3.5 mi                                     |

| Assembly ID | On              | At                   | Assembly Type | Jurisdiction | Post     | Panel 1 Type        | Panel 1 Content         |
|-------------|-----------------|----------------------|---------------|--------------|----------|---------------------|-------------------------|
| 301         | Cannonball      | S of Post Rd         | Decision      | Madison      | New      | FB LOGO             | Madison + logo          |
| 302         | Cannonball      | E of Cap City spur   | Decision      | Madison      | New      | FB LOGO             | Madison + logo          |
| 303         | Cannonball      | E of Cap City spur   | Confirmation  | Madison      | New      | I-SP                | Cannonball Path         |
| 304         | Cannonball      | W of Cap City spur   | Confirmation  | Madison      | New      | I-SP                | Cannonball Path         |
| 305         | Cannonball      | W of Cap City spur   | Decision      | Madison      | New      | FB LOGO             | Madison + logo          |
| 306         | Cannonball      | Arboretum spur       | Decision      | Madison      | New      | FB LOGO             | Madison + logo          |
| 307         | Cannonball      | Arboretum spur       | Decision      | Madison      | New      | FB LOGO             | Madison + logo          |
| 308         | Cannonball      | Arboretum spur       | Decision      | Madison      | New      | I-SP                | Cannonball Path         |
| 311         | Cannonball spur | S of Westview Ln     | Path Access   | Madison      | Exist    | Existing Streetname | Westview Lane           |
| 312         | Cannonball spur | S of Westview Ln     | Path Exit     | Madison      | Exist    | Streetname          | Existing Westview Ln    |
| 313         | Cannonball      | W of Fish Hatchery   | Path Exit     | Madison      | New      | Streetname          | Fish Hatchery Rd        |
| 314         | Fish Hatchery   | S of Cannonball      | Decision      | Dane Co Hwy  | Existing | BIKE LANE           | Existing BIKE LANE      |
| 315         | Fish Hatchery   | N of Cannonball      | Streetname    | Dane Co Hwy  | Existing | Streetname          | Cannonball PATH & icons |
| 316         | Cannonball      | W of Fish Hatchery   | Confirmation  | Madison      | New      | I-SP                | Cannonball Path         |
| 607         | Cannonball      | E of Bike Roundabout | Decision      | Fitchburg    | Exist    | FB LOGO             | Fitchburg + logo        |
| 628         | Post Road       | Cannonball Path      | Streetname    | Madison      | Exist    | Streetname          | Post Road               |
| 639         | Cannonball      | E of Bike Roundabout | Confirmation  | Fitchburg    | New      | FB LOGO             | Fitchburg + logo        |
| 640         | Cannonball      | E of Bike Roundabout | Decision      | Fitchburg    | New      | FB LOGO             | Fitchburg + logo        |

| Panel 2 Type | Panel 2 Content                                       | Panel 3 Type | Panel 3 Content                                                | Panel 4 Type | Panel 4 Content                                                      | Panel 5 Type | Panel 5 Content                                                  |
|--------------|-------------------------------------------------------|--------------|----------------------------------------------------------------|--------------|----------------------------------------------------------------------|--------------|------------------------------------------------------------------|
| FB-A         | Beltline overpass + straight arrow                    | FB-A         | Dwtn Madison + straight<br>arrow                               | FB-A         | Fish Hatchery Rd + right<br>arrow                                    | FB-A         | Jenni & Kyle Preserve<br>+ shelter hiking + right<br>arrow       |
| FB-A         | Dawley Bike Hub+<br>icons+ straight arrow             | FB-A         | Dunn's Marsh Bike<br>Roundabout + straight<br>arrow            | FB-A         | Capital City Trail<br>+icons+ left arrow                             |              |                                                                  |
| FEE          | Trail Pass Not Required                               | FB-D         | Post Rd 0.5 mi                                                 | FB-D         | Dwtn Madison 4 mi                                                    |              |                                                                  |
| FEE          | Trail Pass Not Required                               | FB-D         | Seminole Hwy 0.8 mi                                            | FB-D         | Dunn's Marsh Bike<br>Roundabout 1.4 mi                               |              |                                                                  |
| I-SP         | Cannonball Path                                       | FB-A         | Beltline Overpass + straight arrow                             | FB-A         | Capital City Trail + right arrow                                     |              |                                                                  |
| FB-A         | UW Arboretum SE<br>entrance+ icons + right<br>arrow   | FB-A         | Westview Ln + right<br>arrow                                   |              |                                                                      |              |                                                                  |
| FB-A         | UW Arboretum SE<br>entrance+ icons + left<br>arrow    | FB-A         | Westview Ln + left arrow                                       |              |                                                                      |              |                                                                  |
| FB-A         | Capital City Trail + left<br>arrow                    | FB-A         | Beltline Overpass + left<br>arrow                              | FB-A         | Dunn's Marsh Bike<br>Roundabout + right<br>arrow                     |              |                                                                  |
| I-PA         | TO Cannonball Path                                    | AR           | straight arrow                                                 | Exist Reg    | MOTOR DRIVEN VEHICLES PROHIBITED                                     |              |                                                                  |
| FB-A         | Grandview Blvd/Post Rd<br>+ right arrow               | FB-NA        | Via Westview Ln                                                |              |                                                                      |              |                                                                  |
| FB-A         | Dwtn Madison +<br>straight-left arrow                 | FB-A         | Badger Rd + right arrow                                        |              |                                                                      |              |                                                                  |
| FB-A         | Dtwn Madison + bike +<br>straight arrow               | FB-A         | Cannonball Path + bike/<br>ped + left arrow                    | FB-NA        | Beltline Overpass + bike/<br>ped + left arrow                        |              |                                                                  |
| Streetname   | Fish Hatchery Rd                                      | FB-A         | Beltline Overpass + bike/<br>ped+ right arrow                  |              |                                                                      |              |                                                                  |
| FB-D         | Beltline Overpass 0.7 mi                              | FB-D         | Fitchburg City Limit<br>1.5 mi                                 | FB-D         | Capital City Trail 2.2 mi                                            |              |                                                                  |
| FB-A         | Military Ridge Path<br>+ bike/ped + straight<br>arrow | FB-A         | Verona + straight arrow                                        | FB-A         | Badger Prairie Co Park + icons + straight arrow                      |              |                                                                  |
| Streetname   | Cannonball Path                                       | Warning      | Yellow diamond bike ped<br>symbol                              | AR           | diagonal down arrow                                                  |              |                                                                  |
| FB-D         | Dunn's Marsh Bike<br>Roundabout 0.2 mi                | FB-NA        | Regional Path<br>Connections                                   |              |                                                                      |              |                                                                  |
| FB-NA        | In 300 Feet                                           | FB-A         | Seminole Mtb Co Trails<br>+ icon + down diagonal<br>left arrow | FB-A         | Dawley Hub via Cap.<br>City Path +icons+ down<br>diagonal left arrow | FB-A         | Belleville via Badger<br>State Trl + down<br>diagonal left arrow |

# **Kiosk Schedule**

The following table below lists the planned kiosk assemblies in order of Kiosk ID number.

| Kiosk ID | On              | At                            | Kiosk Type                              | Jurisdiction    | Existing or<br>Proposed | Other Amenities                      | Sign Facing | Placement Notes                                                                      |
|----------|-----------------|-------------------------------|-----------------------------------------|-----------------|-------------------------|--------------------------------------|-------------|--------------------------------------------------------------------------------------|
| 24       | Cannonball Path | Bicycle<br>Roundabout         | Map Kiosk, self<br>registration station | Fitchburg       | Existing                | Bench                                | East/West   | No change to existing kiosk                                                          |
| 74       | Cannonball Path | West of Fish<br>Hatchery Road | Map Kiosk                               | City of Madison | Proposed                | None                                 | South       | Place Kiosk so that the map is oriented north and that viewers will also face north. |
| 75       | Cannonball Path | North of Post<br>Road         | Map Kiosk                               | City of Madison | Existing                | None                                 | West        | Existing Kiosk Map to Remain                                                         |
| 87       | Cannonball Path | Arboretum Spur                | Map Kiosk, rest area                    | City of Madison | Existing                | Bike racks, bench,<br>water fountain | South       | Map is difficult to read due to fogging and condensation.                            |

THIS PAGE INTENTIONALLY LEFT BLANK

