

Bicycle Wayfinding Plan University Avenue THIS PAGE INTENTIONALLY LEFT BLANK Dane County Bicycle Wayfinding Plan: University Avenue 🔳


Table of Contents

ı	Corridor Overview	1
	Introduction	2
	How to Use this Wayfinding Sign Plan	3
	How to read the Sign Assembly Detail Sheets	4
2	Fabrication and Installation Details	5
	Fabrication Specifications	6
	Sign Dimensions	6
	Post Style	8
	Roadway Installation	8
	Shared-Use Path Installation	9
3	Plan Maps	11
4	Sign Assembly Detail Sheets	15
5	Sign Schedule	67

Produced by:



THIS PAGE INTENTIONALLY LEFT BLANK



1: Corridor Overview

Corridor Overview

In 2012, University Avenue between Whitney Way and Allen Boulevard was rebuilt with bike lanes, wide medians, and a sidepath on the north side of the roadway. As a result, it is now a popular bike route between Middleton and central Madison.

The wayfinding plan for this corridor was designed for both bicyclists who use the bike lanes and are those who use the sidepath. The sidepath is considered the "primary" bikeway on the corridor, since it would be preferred by casual cyclists. Both decision and confirmation assemblies will be placed on the sidepath. The bike lanes are considered "secondary". Only decision assemblies will be placed in view of the eastbound bike lanes.



How to Use this Wayfinding Sign Plan

This wayfinding sign plan was developed using the methodology and guidelines in the Dane County Bicycle Wayfinding Manual ("the Manual"). The Manual informed decisions about where to place sign assemblies and the destinations to include on signs. The Manual also provides detailed standards for sign design, fabrication, and installation.

This plan includes the following sections to help field crews with sign placement and installation:

Post Installation

Provides specifications on sign mounting standards and the proper hardware to be used. Some jurisdictions may have their own sign mounting standards that should be followed instead.

Corridor overview maps

Show the approximate locations of the sign assemblies along the entire Cannonball Path corridor. Sign assemblies are labeled by their Assembly ID number

Sign Assembly Detail Sheet

Each Sign Assembly Detail Sheet displays the Assembly Identification code at the top, an image of the sign assembly as it should look mounted to the post, a map of the assembly location, and placement information. Most Detail Sheets also include a photo of the approximate location to aid in placement.

Judgement Required

This sign plan does not provide full engineering documents for each sign placement and installation. The sign placement locations in this guide were made using a combination of aerial satellite images, Google Street View, and field work. Therefore, the locations for each sign assembly are rough estimates.

For each sign assembly, the Sign Assembly Detail Sheet provides approximate distances for the sign assembly placement from both the nearest intersection and from the road or path on which the sign assembly is installed. The distances provided on the Sign Assembly Detail Sheet may point to a deep ditch, a location that blocks another sign, or a location that is blocked from view by overhanging branches. The field crew manager will need to use judgement to install the signs in a location where they are visible from the road or path.

Common Terms Used in this Plan

Sign Assembly

A combination of one or more sign panels mounted to the same post and facing the same direction.

Sign Placement

The approximate location, on a path or street, where the sign assembly should be installed

Sign Panel

One single sign plate. Most of the wayfinding sign assemblies in this guide are have two or more sign panels.

Post Installation

The specific distance from the street,, sidewalk or path that the post should be embedded, and the height of the post that should be used.

Sign Mounting


The height and direction, and sign panel assembly order as mounted to the post

How to Read the Sign Assembly Detail Sheets

The Sign Assembly Detail sheets are displayed in this plan in order of west to east, from the Allen Boulevard to Indian Hills Park. The Sign Assembly ID numbers do not have a particular order. They are only to be used to match the sign assembly on the plan maps, to the Assembly ID in the Detail Sheets.

- Maps in this Sign Plan display the approximate location of each sign assembly, the sign assembly ID number, and the orientation of the sign panel.
- The assembly symbols are rotated to show the direction the sign assembly is to face. The "post" symbol is shown behind the "panel" symbol.





2: Fabrication and Installation Details

Fabrication and Installation Details

Fabrication Specifications

Signs shall be installed in accordance with each governing jurisdiction's standards and specification. For jurisdictions that don't have their own standard sign fabrication specifications, the Wisconsin Department of Transportation's (WisDOT) Standard Specifications for Signs may be used. They may be found at http://wisconsindot.gov/Pages/doing-bus/eng-consultants/cnslt-rsrces/rdwy/stndspec.aspx, under Part 6 – Incidental Construction, Section 637 Signing.

Sign Dimensions

Identification/Shared-Use Paths (I-SP)

- 18" tall x 24" wide
- Highway Gothic font with at least 2" capital letter height; 2.5" height is perferred. Use upper and lower case for text
- Shared-Use Paths should be identified with bicycle and pedestrian symbols




Identification/On-Street Routes (I-OS)

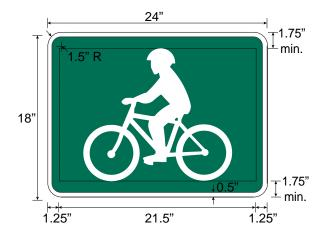
- 18" tall x 24" wide
- · Bicycle rider symbol only
- For "signature" named on-street routes, include the name of the route below the bicycle symbol in Highway Gothic font with at least 2" capital letter height. 2.5" height is preferred. Use upper and lower case for text.

Identification/Path Access (I-PA)

- 18" tall x 24" wide
- Highway Gothic font with at least 2" capital letter height; 2.5" height is preferred.
- "TO" is upper case, path name is upper and lower case
- Shows bicycle and pedestrian mode symbols and the name of the path





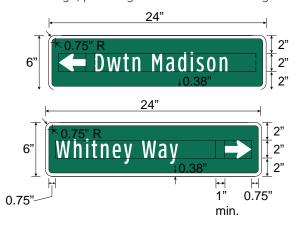


Fingerboards

- 6", 9", or 12" tall x 24" wide
- · Highway Gothic font with 2" capital letter height.
- Use upper and lower case for text
- Standard horizontal spacing between the main elements of a fingerboard (arows, text, symbols, and distance) is one inch (1"); the recommended minimum spacing is 3/4".

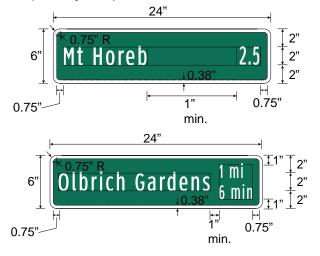
Fingerboard Arrow Panel (FB-A)

- · Shows destination name and directional arrows
- Place left and through arrows on the far left of the sign; place right arrows on the far right



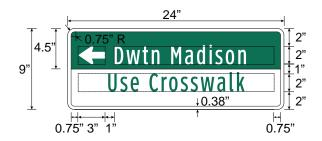
Fingerboard Distance Panel (FB-D)

Shows destination name and distance (and optionally, time)



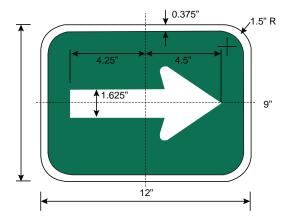
Fingerboard Navigation Aid Panel (FB-NA)

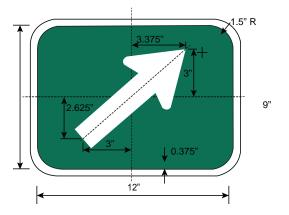
- Combines the FB-A or FB-D panels with supplementary information to help cyclists use preferred route
- Green text on white background
- Center text, except when accompanied by an arrow, in which case it should be justified to the opposite side of the arrow



Arrow Plaques (AR)

- 9" tall x 12" wide
- Any of the standard MUTCD directional arrow plates may be used





Installation Details

Signs and sign posts shall be installed according to the governing jurisdiction's standards and specifications. For jurisdictions that don't have their own standards, the following may be used.

Post style

Sign posts should allow signs to be mounted on all four sides. The following post styles are acceptable:

- 2" square perforated galvanized post
- 2 3/8" round galvanized post
- 4" square wood post (for parks and natural settings)

The length of the post and the depth of the embedment will depend upon the overall weight of the signs and the soil/pavement conditions.

Roadway Installation

Posts of 12' in height can usually accommodate an identification panel with two fingerboard panels.

Wayfinding assemblies should be installed on separate posts from existing signs, except where they do not conflict with the existing sign.

- Wayfinding assemblies may be placed above parking restriction signs.
- Wayfinding assemblies may be placed below Bike Lane signs.
- The post may need to be replaced with a longer post to maintain the 7' minimum vertical clearance.

Urban Roadways

Vertical Clearance

 Minimum of 7 feet from the ground to the bottom edge of the sign.

Lateral Clearance

- Minimum of 2 feet from face of the curb to the side edge of the sign (post should be installed at least 3 feet from the face of the curb).
- In dense commercial areas where existing posts are close to the curb: 1 foot from face of curb to edge of sign (post should be in-stalled at least 2 feet from face of curb).
- · Signs should not intrude into a sidewalk.

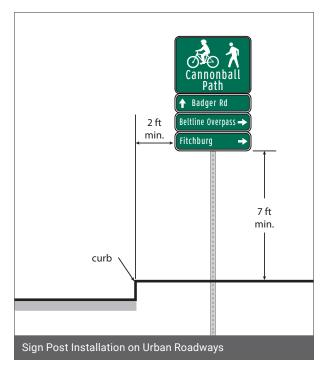
Rural Roadways

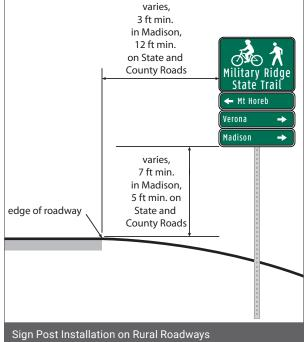
Vertical Clearance

- Municipal Streets: Refer to local jurisdiction standards.
- State and County Roads: Minimum of 5 feet from the pavement to the bottom edge of the sign.

Lateral Clearance

- Municipal Streets: Refer to local jurisdiction standards.
- State and County Roads: minimum of 12 feet from the edge of the travel lane to the edge of the sign.

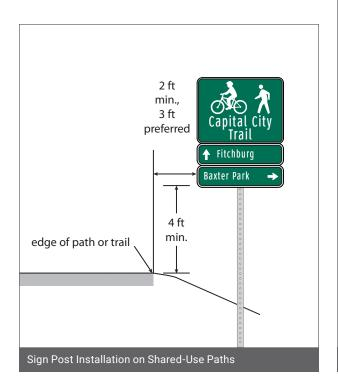




Shared-Use Path Installation

Posts of 10' in height can usually accommodate an identification panel with two fingerboard panels. This height will allow for the installation of supplementary signs while maintaining a minimum 4' height as measured from the height of the shared use path to the bottom edge of the bottom sign.

It is common on shared-use paths for two sign assemblies to be mounted on the same sign post. If signs are mounted perpendicularly using standard bolts, longer posts may be required. Alternatively, jurisdictions may consider the use of wing brackets to allow two or more signs to be mounted perpendicularly at the same height.



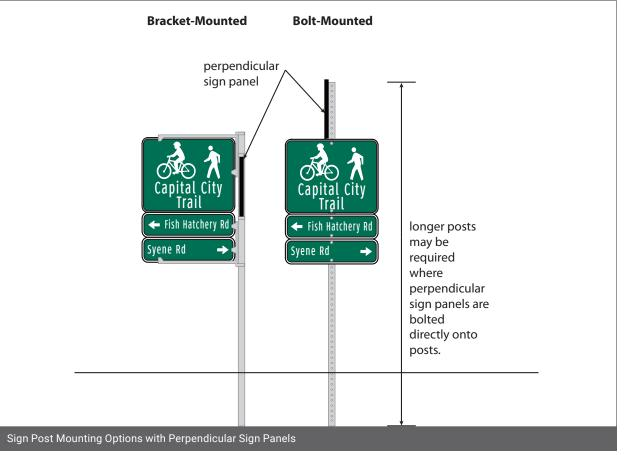
Shared Use Paths

Vertical Clearance


- Minimum of 4 feet from the height of the shared use path to the bottom edge of the sign.
- For signs placed overhead of shared-use paths, a minimum of 8 feet vertically over entire width of shared-use path.
- Mile Markers along shared-use paths should be installed so the bottom of the sign is 3 feet from the height of the shared-use path.

Lateral Clearance

- Preferred: 3 feet from the edge of the path to the side edge of the sign (post should be installed at least 4 feet from the edge of the path).
- Minimum: 2 feet from the pavement to the side edge of the sign (post should be installed at least 3 feet from the edge of the path).



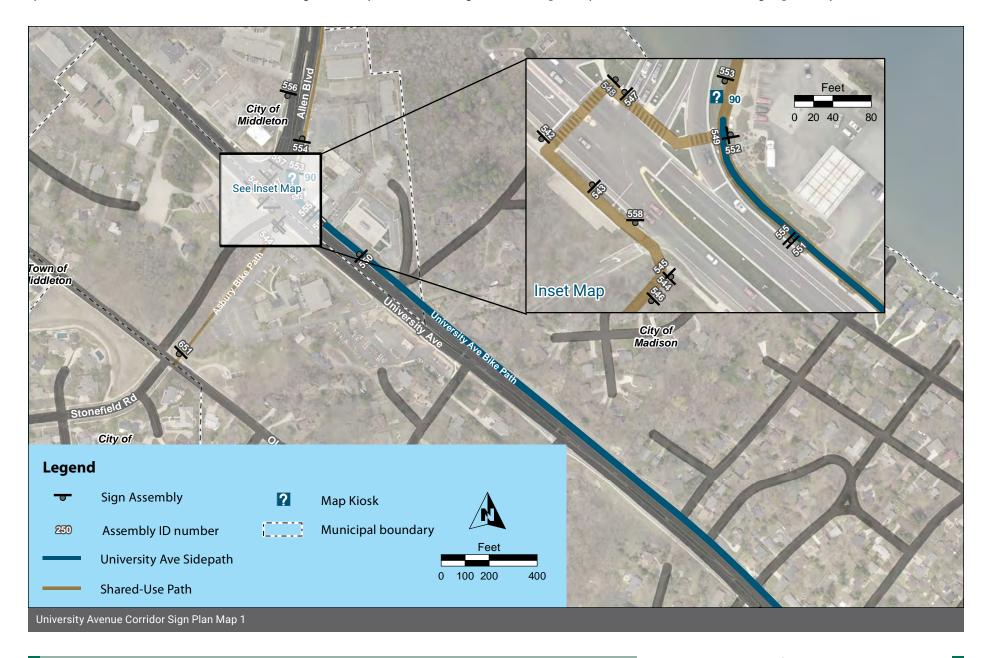
THIS PAGE INTENTIONALLY LEFT BLANK

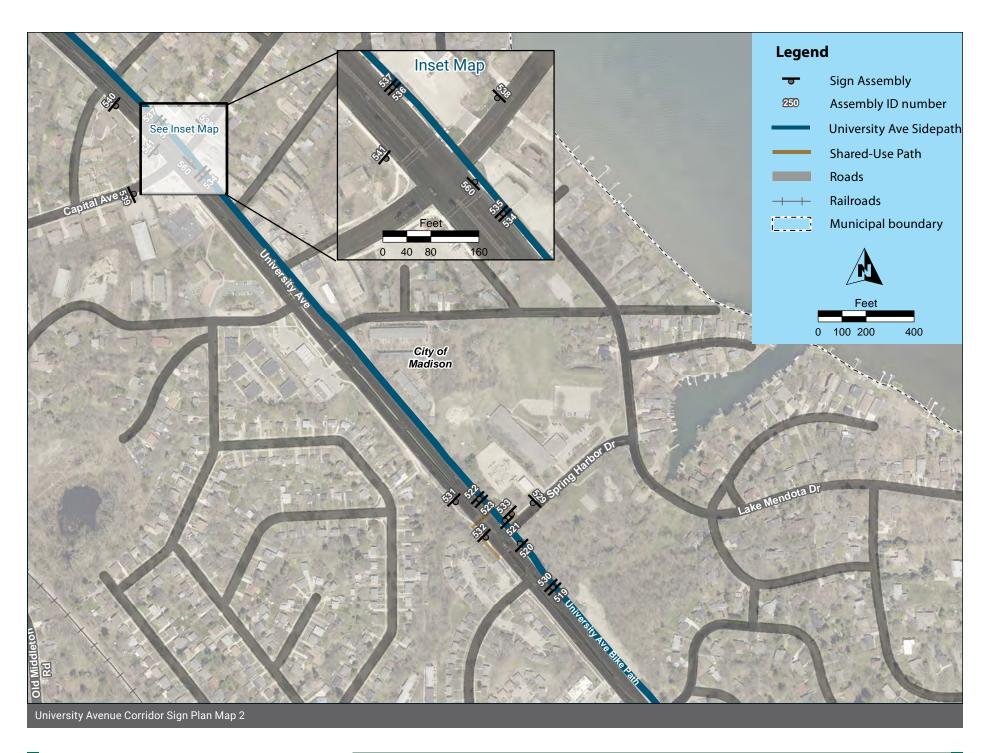


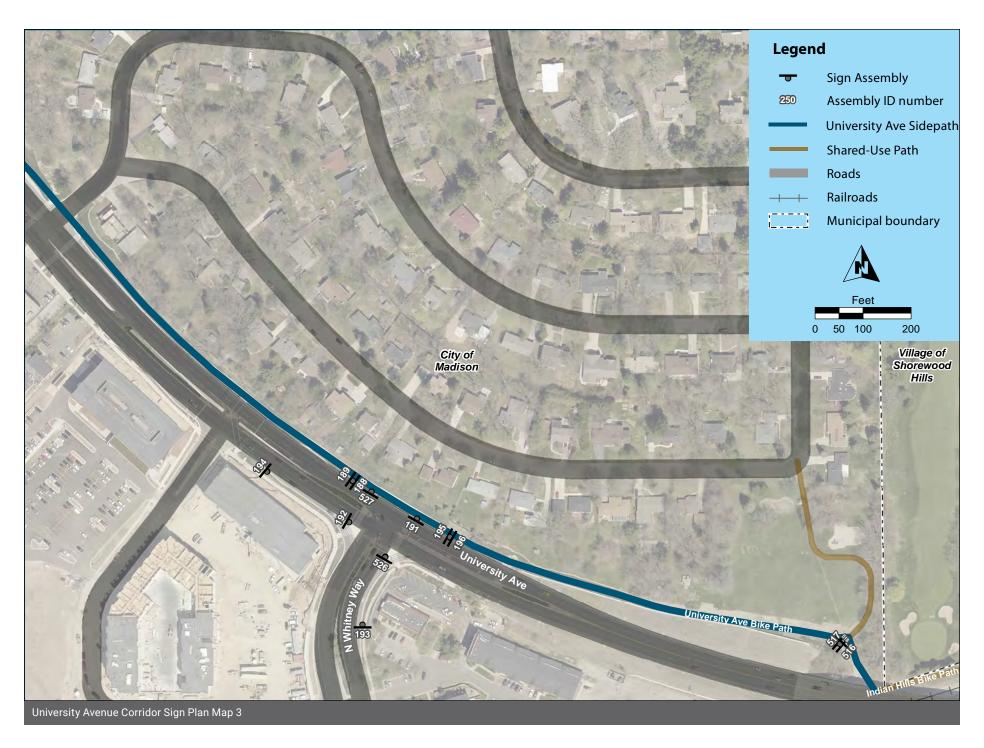
3: Plan Maps


Plan Maps

The following 4 pages show the wayfinding sign plan for the University Avenue corridor. Sign Assemblies are labeled with their Assembly ID number. The symbols are rotated to show the direction the sign assembly should be facing, so that the "post" symbol is shown behind the sign "panel" symbol.









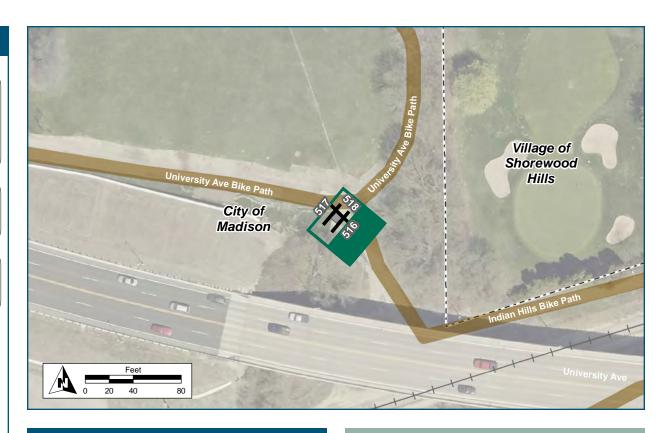
4: Sign Assembly Detail Sheets

Spring Harbor Middle School

← Middleton

Merril Springs Rd 🗾





Location

On University Avenue Sidepath

At Indian Hills Park

Installation Details

Assembly Type Decision

Jurisdiction City of Madison

Post New

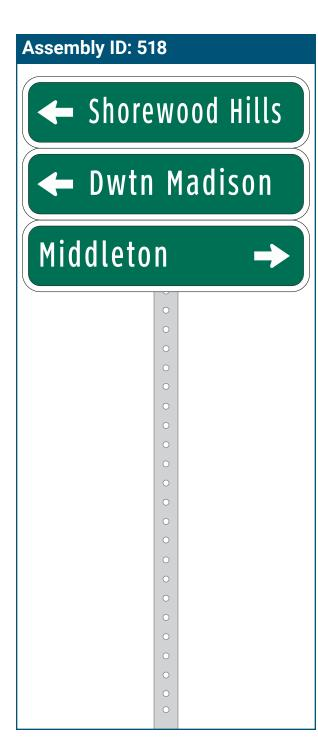
Other Assemblies Back to back with #517,

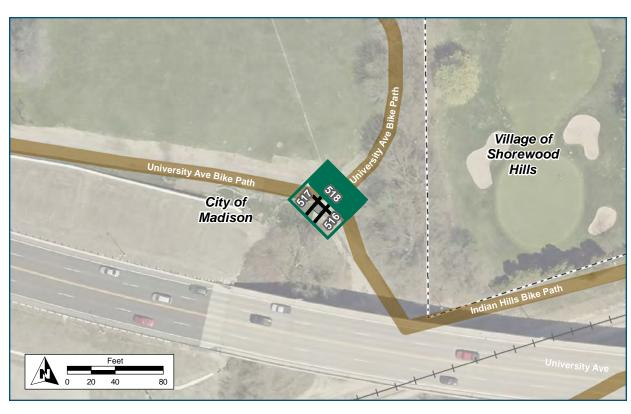
Perpendicular to #518

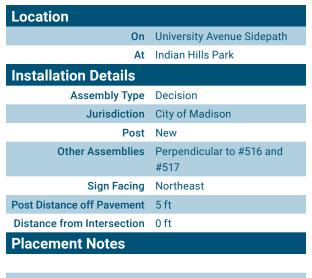
Sign Facing Southeast


Post Distance off Pavement 5 ft

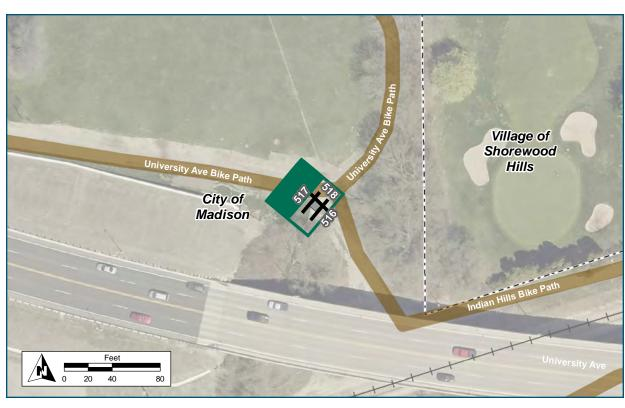
Distance from Intersection 0 ft







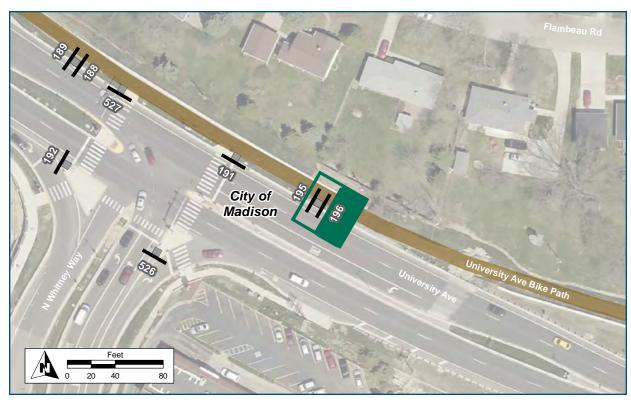






Assembly ID: 196 Middleton

Old Middleton Rd Via Whitney Way



Location

On University Avenue Westbound

At East of Whitney Way

Installation Details

Assembly Type Decision

Jurisdiction Dane County Highway

Post New

Other Assemblies Back to Back with #195

Sign Facing Southwest

Post Distance off Pavement 3 ft from sidepath

Distance from Intersection 85 feet east of crosswalk

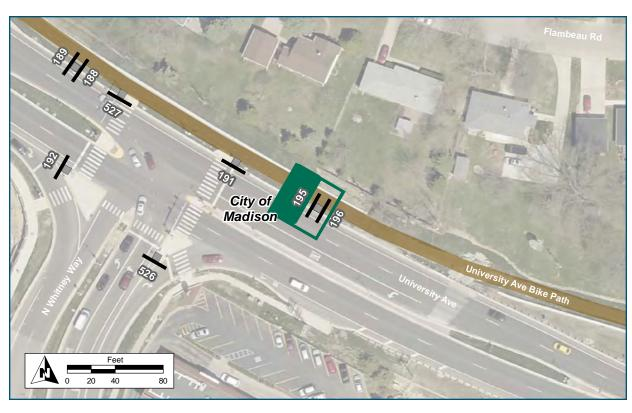


Shorewood 1.2 mi 7 min Dwtn 3.7 mi



3.7 mi 22 min





Location

On University Avenue Westbound

At East of Whitney Way

Installation Details

Assembly Type Confirmation

Jurisdiction Dane County Highway

Post New


Other Assemblies Back to Back with #196

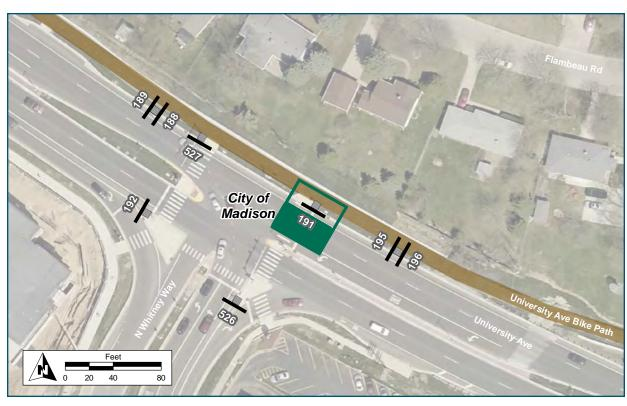
Sign Facing Southeast

Post Distance off Pavement 3 ft from sidepath

Distance from Intersection 85 feet east of crosswalk







Location

On University Avenue Westbound

At North of Whitney Way

Installation Details

Assembly Type Decision

Jurisdiction Dane County Highway

Post Existing

Other Assemblies None

Sign Facing Southwest

Post Distance off Pavement 3 ft from curb

Distance from Intersection 0 ft from stop bar

Placement Notes

Place on traffic signal pole, above pedestrian signal head.

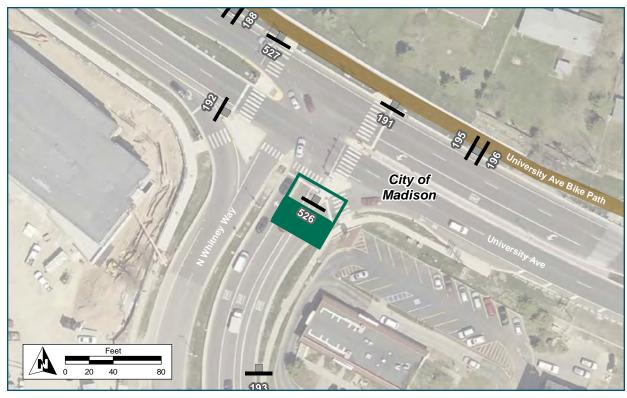






Use Crosswalk for Path





Location

On Whitney Way Northbound

At University Avenue

Installation Details

Assembly Type Decision

Jurisdiction City of Madison

Post Existing

Other Assemblies Diamond Warning Sign

Sign Facing Southwest

Post Distance off Pavement 2 ft from curb

Distance from Intersection 5-6 ft south of stop line

Placement Notes

Mount on traffic signal post at the tip of the porkchop island.

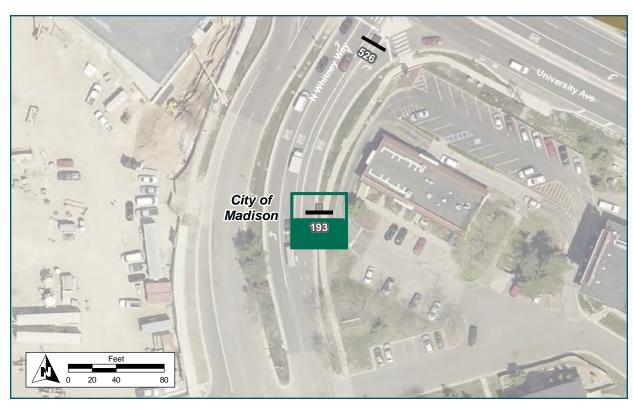






Use Crosswalk for Path





Location

On Whitney Way Northbound

At South of University Avenue

Installation Details

Assembly Type Decision

Jurisdiction City of Madison

Post New

Other Assemblies None

Sign Facing South

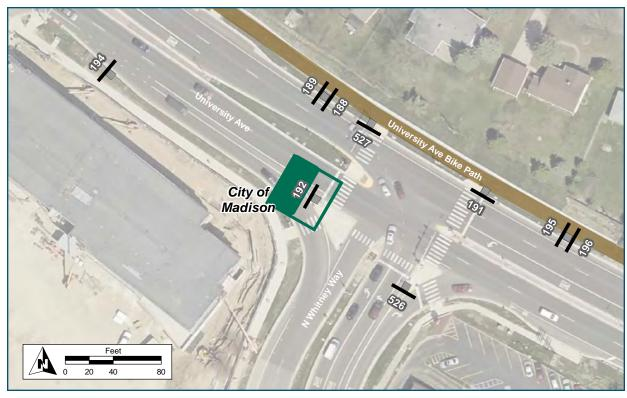
Post Distance off Pavement 3 ft from curb

Distance from Intersection 140-150 feet S of crosswalk and 40 feet N of the start of

the solid bike lane







Location

On University Avenue Eastbound

At Whitney Way

Installation Details

Assembly Type Turn

Jurisdiction Dane County Highway

Post Existing

Other Assemblies None

Sign Facing Northwest


Post Distance off Pavement 3 ft from curb

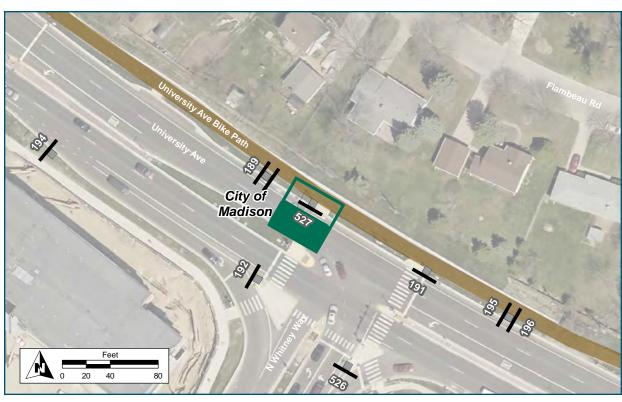
Distance from Intersection 0 ft

Placement Notes

Place on existing traffic signal post. Mount at same height as pedestrian signal head to maintain vertical clearance.







Location

On University Avenue Westbound

At North of Whitney Way

Installation Details

Assembly Type Decision

Jurisdiction Dane County Highway

Post Existing

Other Assemblies None

Sign Facing Southwest

..


Post Distance off Pavement 3 ft from curb

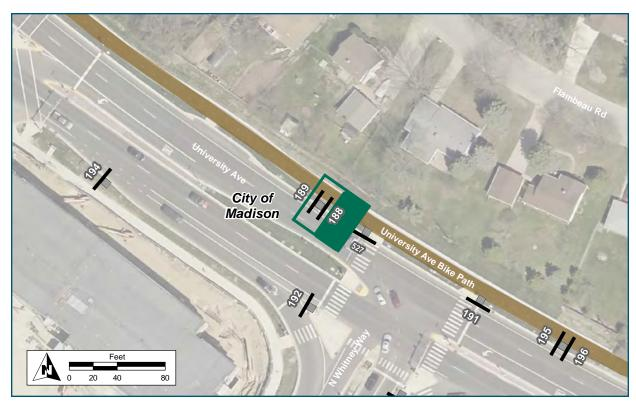
Distance from Intersection 1 ft W of crosswalk

Placement Notes

Place on existing traffic signal post, above pedestrian signal head.







Location

On University Avenue Westbound

At East of Whitney Way

Installation Details

Assembly Type Confirmation

Jurisdiction Dane County Highway

Post Existing

Other Assemblies Existing "Bike Lane" Sign,

Back to back with #189

Sign Facing Southeast

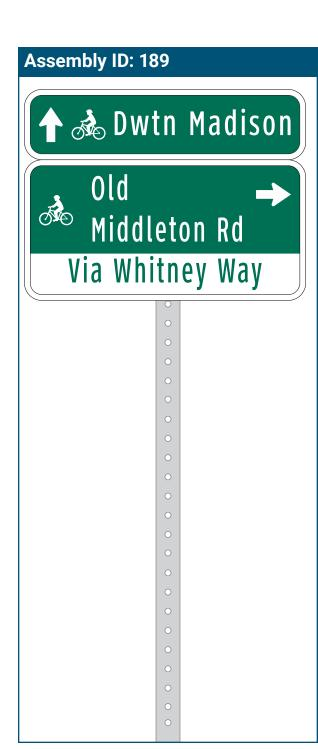
Post Distance off Pavement 3 ft from curb

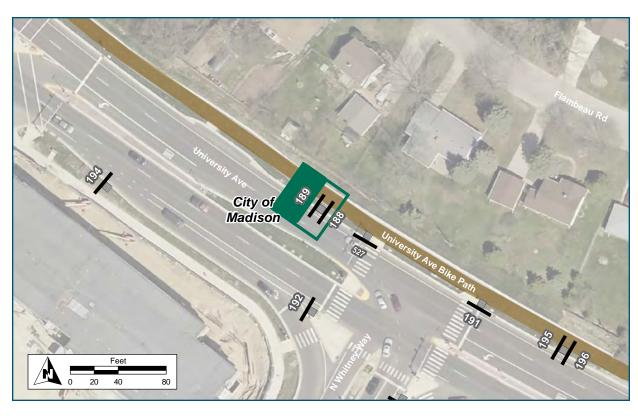
Distance from Intersection 45 feet west of crosswalk

Placement Notes

Place new sign panels below existing Bike Lane sign.







On University Avenue Westbound At East of Whitney Way Installation Details Assembly Type Decision Jurisdiction Dane County Highway Post Existing Other Assemblies Back to back with #188 Sign Facing Northwest Post Distance off Pavement 3 ft from curb Distance from Intersection 45 feet west of crosswalk Placement Notes



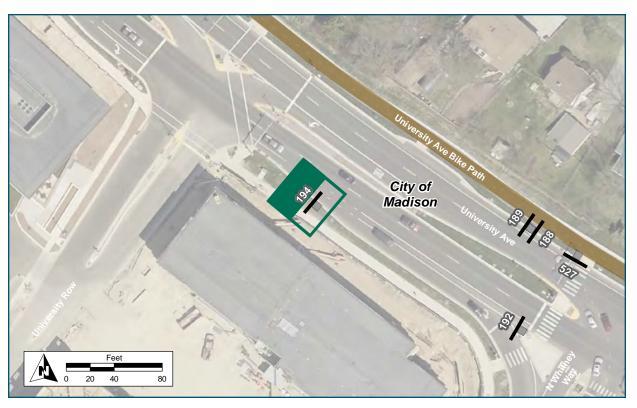




Use Crosswalk for Path



0 0



Location

On University Avenue Eastbound

At West of Whitney Way

Installation Details

Assembly Type Decision

Jurisdiction Dane County Highway

Post New


Other Assemblies None

Sign Facing Northwest

Post Distance off Pavement 4 ft from curb

Post distance on Pavement 4 it nome curb

Distance from Intersection Install 25 feet east of "Whitney Way" sign







On University Avenue Path At Southwest of Craig Avenue Installation Details Assembly Type Decision Jurisdiction Dane County Highway Post New Other Assemblies Back to back with #520 Sign Facing Southeast Post Distance off Pavement 2 ft from curb Distance from Intersection 50 feet southwest of crosswalk Placement Notes



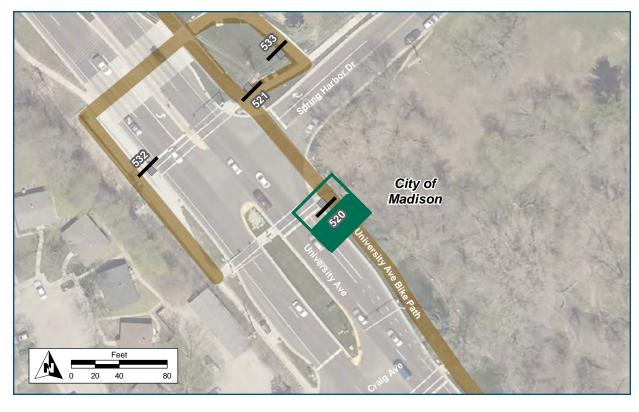




Location			
On	University Avenue Path		
At	Southwest of Craig Avenue		
Installation Details			
Assembly Type	Confirmation		
Jurisdiction	Dane County Highway		
Post	New		
Other Assemblies	Back to back with #519		
Sign Facing	Northwest		
Post Distance off Pavement	2 ft from curb		
Distance from Intersection	50 feet southwest of crosswalk		
Placement Notes			



Assembly ID: 520 University Ave Land Spring Hrbr School Lake Mendota Dr



On University Avenue Path At Spring Harbor Drive Installation Details Assembly Type Decision Jurisdiction Dane County Highway Post Existing Other Assemblies Existing "BIKE ROUTE" sign Sign Facing Southeast Post Distance off Pavement 3 ft from curb Distance from Intersection 0 ft Placement Notes Remove existing "BIKE ROUTE" sign.

University Ave → Underpass



0

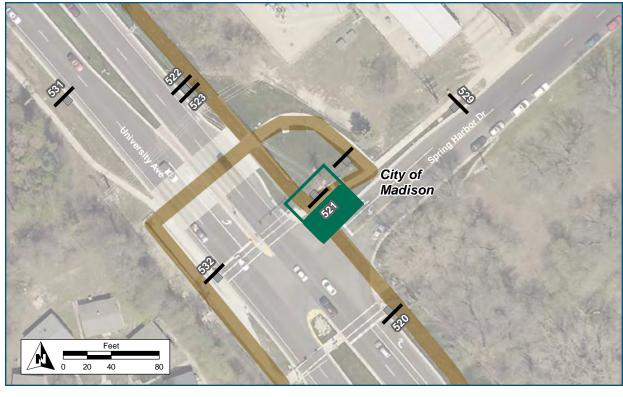
0

0

0

0

0



Location

On University Avenue Sidepath

At North of Spring Harbor Drive

Installation Details

Assembly Type Decision

Jurisdiction City of Madison

Post New

Other Assemblies None

Sign Facing Southeast

Post Distance off Pavement 3 ft east of sidepath


Distance from Intersection 3 ft north of sidewalk

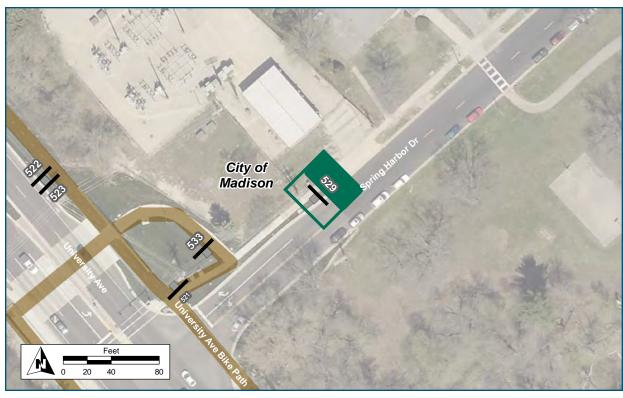






On	Underpass Ramp		
At	Spring Harbor Drive		
Installation Details			
Assembly Type	Decision		
Jurisdiction	City of Madison		
Post	Existing		
Other Assemblies	"No Parking" sign		
Sign Facing	Northwest		
Post Distance off Pavement	4 ft from path		
Distance from Intersection	15 feet northwest of sidewalk and path junction.		
Placement Notes			





Location

On Spring Harbor Drive

At Northeast of University Ave

Installation Details

Assembly Type Decision

Jurisdiction City of Madison

Post Existing

Other Assemblies "No Parking" sign

Sign Facing Northeast

Post Distance off Pavement 3 ft from curb

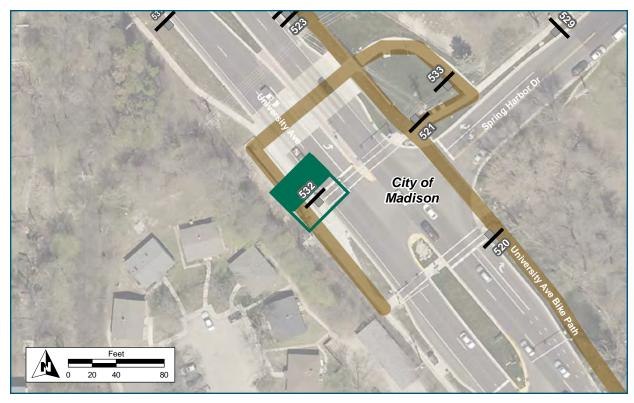
Distance from Intersection 140 northeast of crosswalk

Placement Notes

Add this assembly to top of post, move "No Parking" sign down. May need longer post.







Location

On University Avenue

At Southwest of Spring Harbor

Installation Details

Assembly Type Decision

Jurisdiction Dane County Highway

Post Existing

Other Assemblies None

Sign Facing Northwest

..

Post Distance off Pavement 2 ft from curb

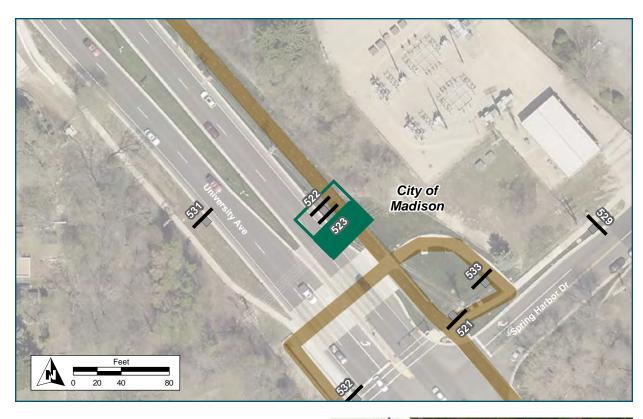
Distance from Intersection 0 ft

Placement Notes

Install above traffic signals.







On University Avenue Sidepath At Northwest of Underpass Installation Details Assembly Type Confirmation Jurisdiction Dane County Highway Post New Other Assemblies Back to back with #522 Sign Facing Southeast Post Distance off Pavement 3 ft from path Distance from Intersection About 140 feet northwest of crosswalk Placement Notes



Downtown Madison









Location

On University Avenue Sidepath

At Northwest of Underpass

Installation Details

Assembly Type Decision

Jurisdiction Dane County Highway

Post New

Other Assemblies Back to back with #523

Sign Facing Northwest

Post Distance off Pavement 3 ft from path

Distance from Intersection About 140 feet northwest of

crosswalk





Lake Mendota Dr



Spring ->
Hrbr School

Access Underpass at Crosswalk









Location

On University Ave

At Northwest of Underpass

Installation Details

Assembly Type Decision

Jurisdiction Dane County Highway

Post New

Other Assemblies None


Sign Facing Northwest

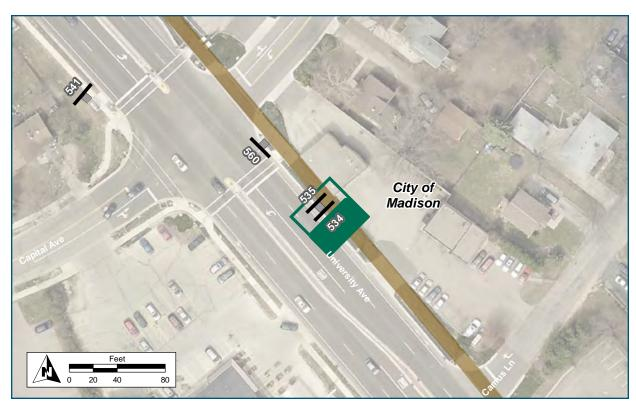
Post Distance off Pavement 3ft from curb

Distance from Intersection 200 feet northwest of

crosswalk







Location

On University Avenue Sidepath

At Southeast of Capital Avenue

Installation Details

Assembly Type Decision

Jurisdiction Dane County Highway

Post New


Other Assemblies Back to back with 535

Sign Facing Southwest

Post Distance off Pavement 3 ft from sidepath

 $\textbf{Distance from Intersection} \quad 50 \text{ feet southeast of} \quad$

crosswalk





Spring 0.4 mi Hrbr School ^{2 min}



Shorewood 12 min Hills



Dwtn Madison

4.5 mi 27 min





Location

On University Avenue Sidepath

At Southeast of Capital Avenue

Installation Details

Assembly Type Confirmation

Jurisdiction Dane County Highway

Post New

Other Assemblies Back to back with #534

Sign Facing Northwest

Post Distance off Pavement 3 ft from sidepath

Distance from Intersection 50 feet southeast of

crosswalk





Middleton



Access Sidepath by Crossing University Ave





Location

On Capital Avenue

At Southwest of University Ave

Installation Details

Assembly Type Decision

Jurisdiction City of Madison

Post Replace

Other Assemblies Existing "No Parking" sign

Sign Facing West

Post Distance off Pavement 3 ft from curb

Distance from Intersection

Placement Notes

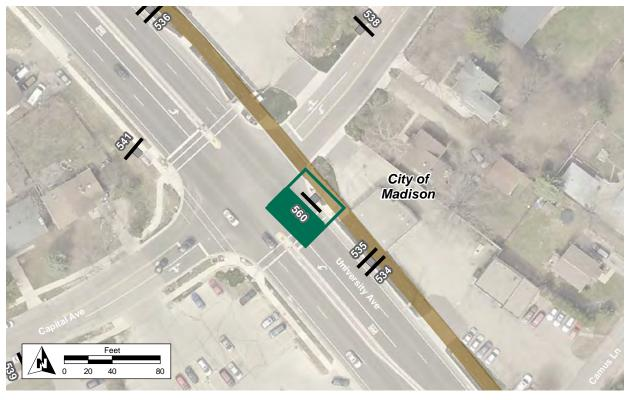
Mount above existing "No Parking" sign. Use longer post to maintain vertical clearance.





🗕 🚵 Middleton





Location

On University Avenue

At Southwest of Capital Ave

Installation Details

Assembly Type Decision

Jurisdiction Dane County Highway

Post New

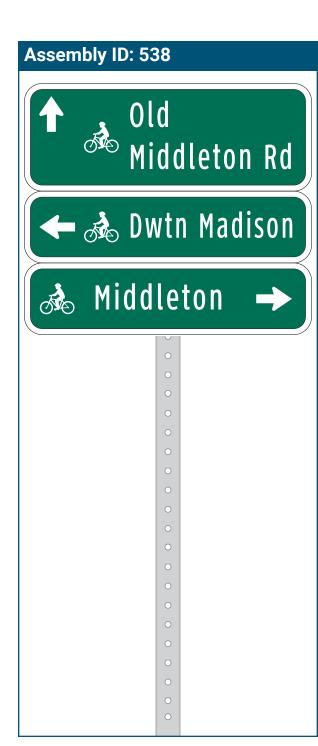
Other Assemblies None

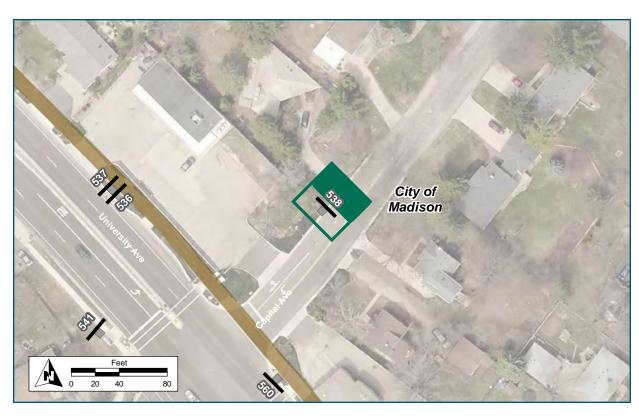
Sign Facing Southwest

Post Distance off Pavement 3 ft

Distance from Intersection 10 ft northwest of crosswalk







Location	
On	Capital Avenue
At	Northeast of University Ave
Installation Details	
Assembly Type	Decision
Jurisdiction	City of Madison
Post	New
Other Assemblies	None
Sign Facing	Northeast
Post Distance off Pavement	2 ft from curb
Distance from Intersection	About 110 feet northeast of sidepath crosswalk
Placement Notes	

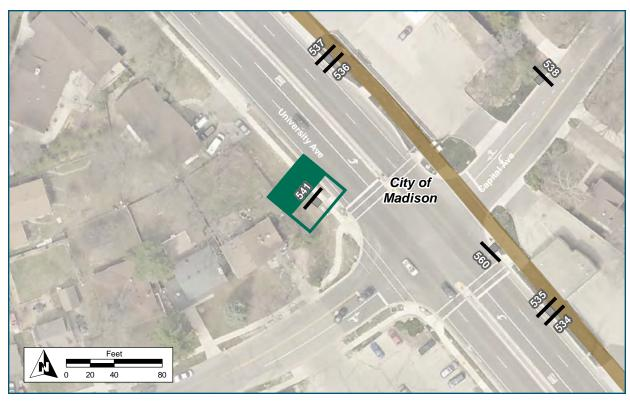






Old Middleton Rd
Via Capital Ave





Location

On University Avenue Eastbound

At Northwest of Capital Avenue

Installation Details

Assembly Type Decision

Jurisdiction Dane County Highway

Post New

Other Assemblies None

Sign Facing Northwest

Post Distance off Pavement 3 ft SW of sidewalk

Distance from Intersection 4 feet NW of bus shelter,, 25

feet northwest of crosswalk







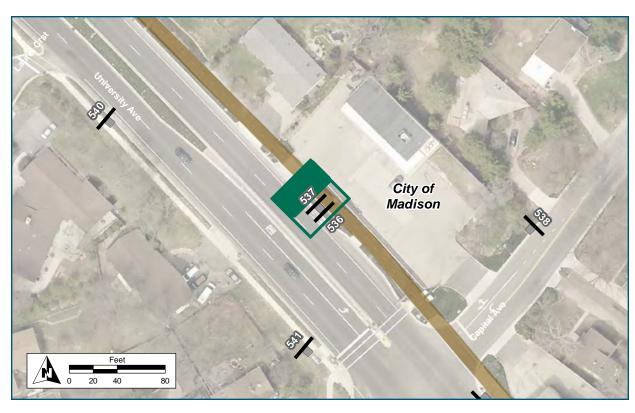
On University Avenue Sidepath At Northwest of Capital Avenue Installation Details Assembly Type Confirmation Jurisdiction Dane County Highway Post Existing Other Assemblies Existing "Bike Lane" sign, Back to back with #537 Sign Facing Southeast Post Distance off Pavement 3 ft from sidepath Distance from Intersection 105 feet NW of Capital Ave sidewalk. May need longer post.

Placement Notes

Place under existing "Bike Lane" sign.

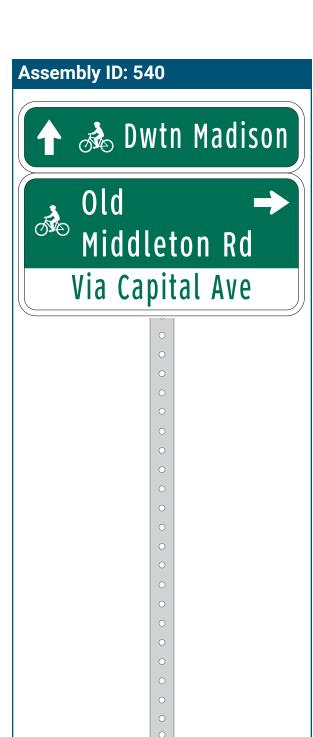






Location			
On	University Avenue Sidepath		
At	Northwest of Capital Avenue		
Installation Details			
Assembly Type	Decision		
Jurisdiction	Dane County Highway		
Post	Existing		
Other Assemblies	Back to back with #536 and bike lane sign		
Sign Facing	Northwest		
Post Distance off Pavement	3 ft from sidepath		
Distance from Intersection	105 feet NW of Capital Ave sidewalk. May need longer post.		
Placement Notes			







Location

On University Avenue Eastbound

At Northwest of Capital Avenue

Installation Details

Assembly Type Decision

Jurisdiction Dane County Highway

Post New

Other Assemblies None

Sign Facing Northwest

Post Distance off Pavement 3 ft from curb

Distance from Intersection 280 feet northwest of

crosswalk

Placement Notes

Install next to painted bike lane symbol.





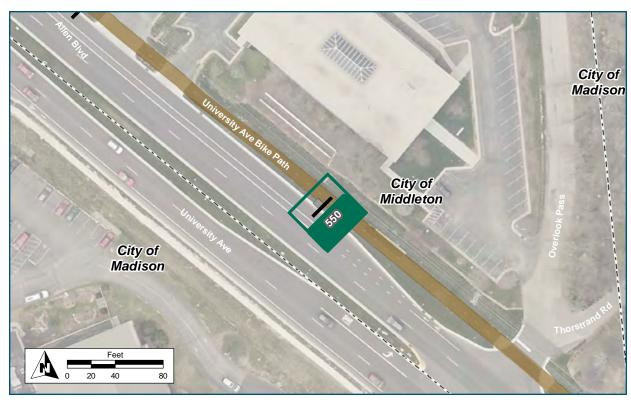
Dwtn Middleton

Use Sidepath and Crosswalks









Location

On University Avenue Westbound

At Northwest of Overlook Pass

Installation Details

Assembly Type Decision

Jurisdiction Dane County Highway

Post Replace

Other Assemblies Existing "No Parking" sign

Sign Facing Southeast

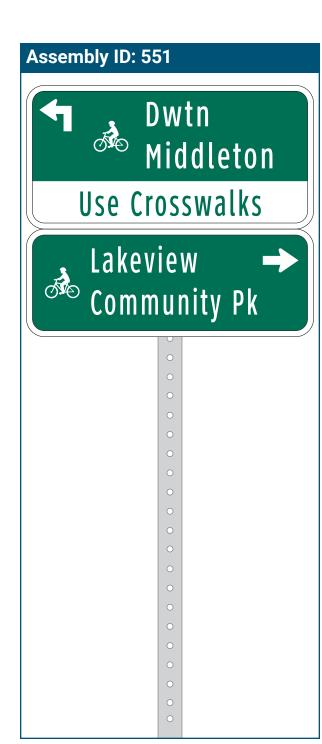
Post Distance off Pavement 3 ft from sidepath

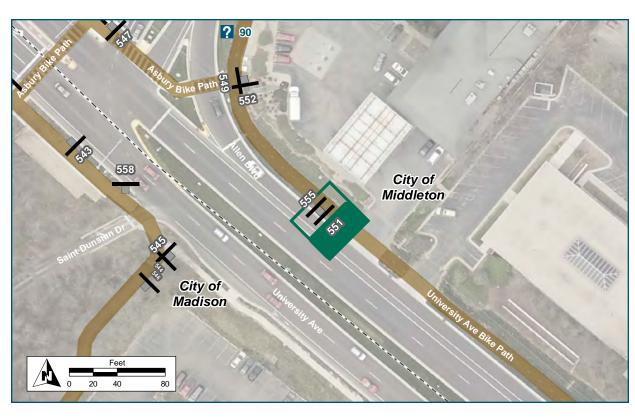
Distance from Intersection About 200 ft NW of Overlook pass

Placement Notes

Place signs above existing "No Parking" sign. Replace with longer pole to maintain vertical clearance.



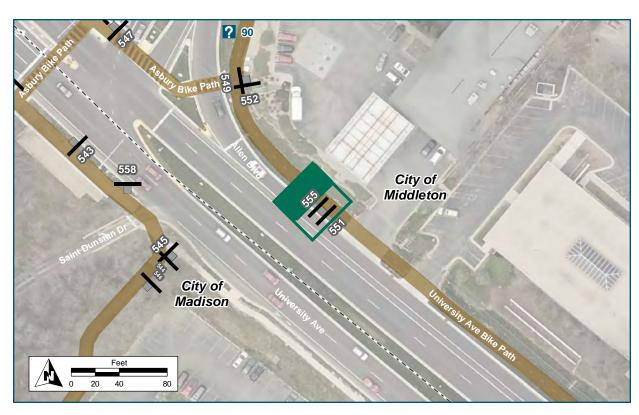




Location	
On	University Avenue Westbound
At	Southeast of Allen Boulevard
Installation Details	
Assembly Type	Decision
Jurisdiction	Dane County Highway
Post	New
Other Assemblies	Back to back with #555
Sign Facing	Southeast
Post Distance off Pavement	3 ft from sidepath
Distance from Intersection	20-25 feet west of driveway. 25-30 feet east of "No Engine Braking" sign.
Placement Notes	



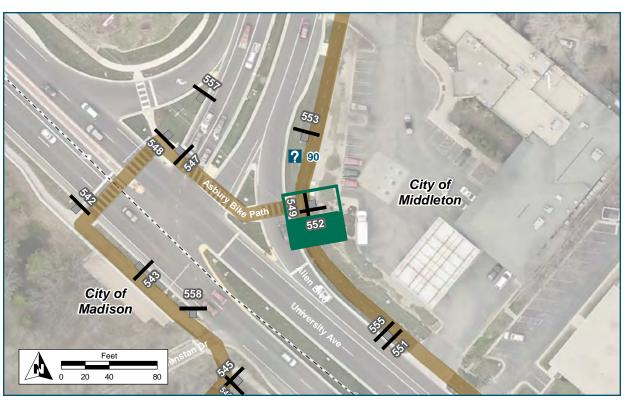




Location			
On	University Avenue		
At	Southeast of Allen Boulevard		
Installation Details			
Assembly Type	Confirmation		
Jurisdiction	Dane County Highway		
Post	New		
Other Assemblies	Back to back with #551		
Sign Facing	Northwest		
Post Distance off Pavement	3 ft from sidepath		
Distance from Intersection	20-25 feet W of driveway. 25-30 feet E of "No Engine Braking" sign.		
Placement Notes			



Assembly ID: 552 Dwtn Middleton Via Old Middleton Rd



Location

On University Avenue Sidepath

At Northeast of Allen Boulevard

Installation Details

Assembly Type Decision

Jurisdiction Dane County Highway

Post New

Other Assemblies Perpendicular to #549

Sign Facing South

Post Distance off Pavement 3 ft east of sidepath

Distance from Intersection 0 ft

Placement Notes

Install across from sidewalk ramp.

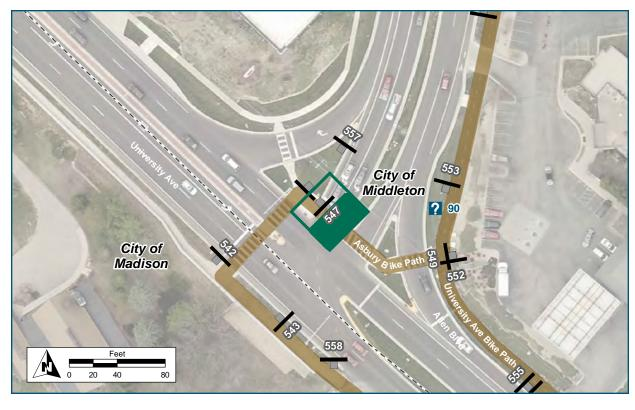




Old Middleton Rd



Dwtn Middleton



Location

On Allen Boulevard SE-bound

At North of University Avenue

Installation Details

Assembly Type Decision

Jurisdiction Dane County Highway

Post Existing traffic pole

Other Assemblies None

Sign Facing Southeast

Post Distance off Pavement 3 ft from curb

Distance from Intersection 0

Placement Notes

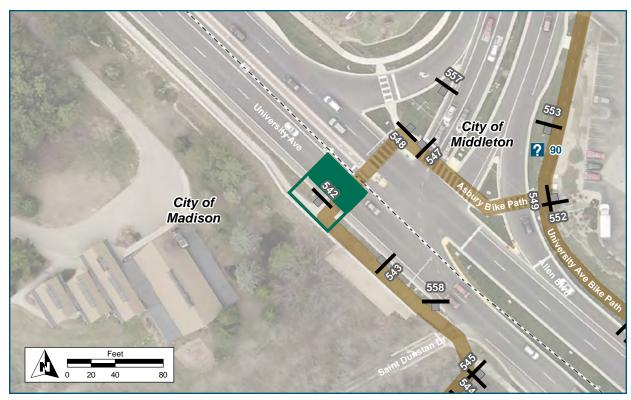
Mount above pedestrian signal heads.





← Old Middleton Rd





Location

On University Avenue Eastbound

At South of Allen Boulevard

Installation Details

Assembly Type Dane County Highway

Jurisdiction Existing

Post None

Other Assemblies None


Sign Facing Northeast

Post Distance off Pavement 3 ft

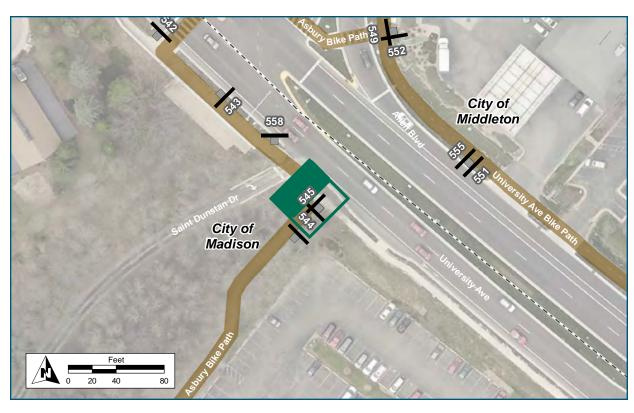
Distance from Intersection 0 ft

Placement Notes

Mount above pedestrian signal heads.

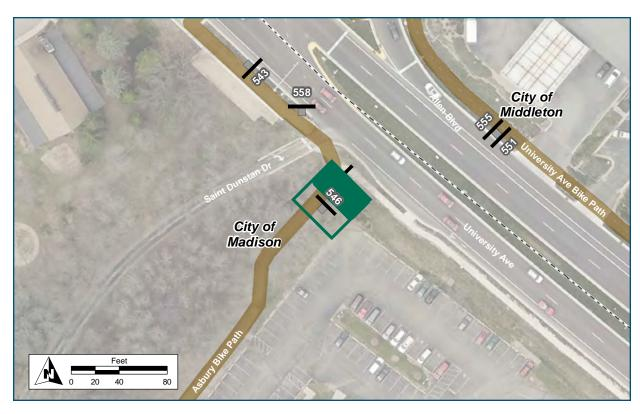






On Asbury Bike Path At South of University Avenue Installation Details Assembly Type Decision Jurisdiction City of Madison Post New Other Assemblies Perpendicular to #544 Sign Facing Northwest Post Distance off Pavement 4 ft from edge of path Distance from Intersection 4 ft south of sidewalk Placement Notes

Assembly ID: 546 Old 0.1 mi 1 min Middleton Rd 0.2 mi Stonefield Rd 1 min Dwtn Middleton 1.0 min 1.6 mi



Location On Asbury Bike Path At South of University Avenue Installation Details Assembly Type Confirmation Jurisdiction City of Madison Post New Other Assemblies None

Sign Facing Northeast

Post Distance off Pavement 3 ft

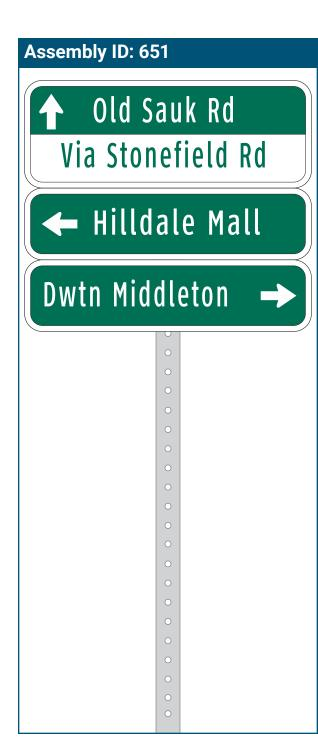
Distance from Intersection 30-40 feet southwest of intersection of path and

sidewalk.

Placement Notes

Should be visible from sidewalk.



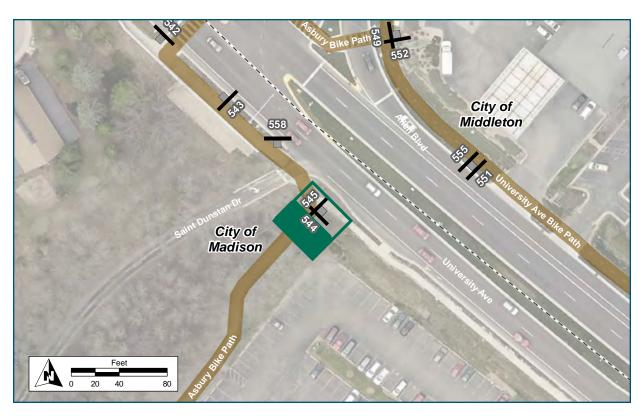




On	Asbury Bike Path
At	North of Old Middleton Rd
Installation Details	
Assembly Type	Decision
Jurisdiction	City of Madison
Post	New
Other Assemblies	None
Sign Facing	Northeast
Post Distance off Pavement	3 ft
Distance from Intersection	10 feet north of sidewalk
Placement Notes	

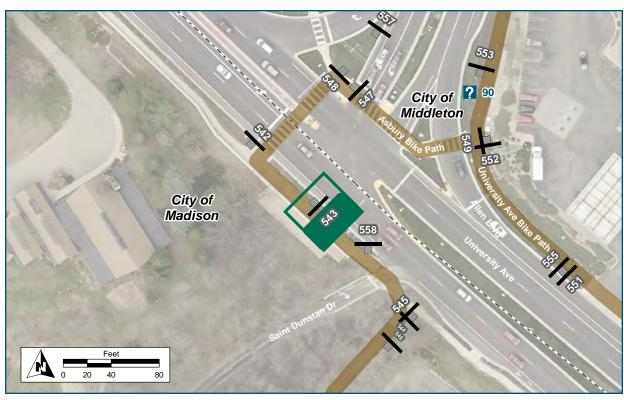
Use Crosswalks for University Ave Sidepath

- ← Allen Blvd
- ← Lakeview Community Pk



On Asbury Bike Path At South of University Avenue Installation Details Assembly Type Decision Jurisdiction City of Madison Post New Other Assemblies Perpendicular to #545 Sign Facing Southwest Post Distance off Pavement 4 ft from edge of path Distance from Intersection 4 ft south of sidewalk Placement Notes





Location

On University Avenue Eastbound

At South of Allen Boulevard

Installation Details

Assembly Type Turn

Jurisdiction Dane County Highway

Post Existing

Other Assemblies None


Sign Facing Southeast

Post Distance off Pavement 3 ft from sidewalk

Distance from Intersection 0

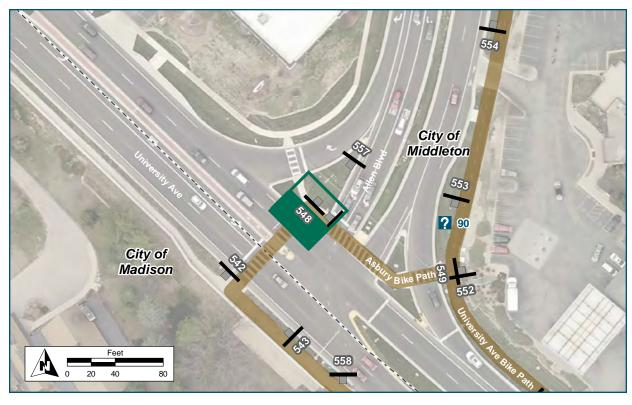
Placement Notes

Use traffic signal pole. Mount perpendicular to traffic signals.









Location

On Allen Boulevard SE-bound

At North of University Avenue

Installation Details

Assembly Type Turn

Jurisdiction Dane County Highway

Post New

Other Assemblies None

Sign Facing Southwest

Post Distance off Pavement 4 feet off concrete pad

Distance from Intersection 0 ft

Placement Notes

Install on porkchop island.

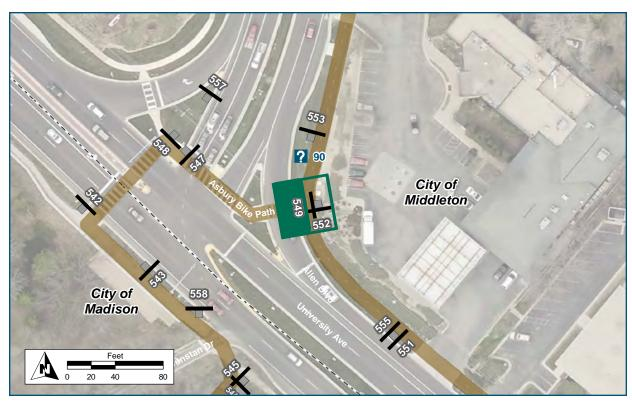




- **←** Marshall Park
- ← Lakeview Community Pk

Dwtn Madison





Location

On University Avenue Sidepath

At Northeast of Allen Boulevard

Installation Details

Assembly Type Decision

Jurisdiction Dane County Highway

Post New

Other Assemblies Perpendicular to #552

Sign Facing West

Post Distance off Pavement 3 ft east of sidepath

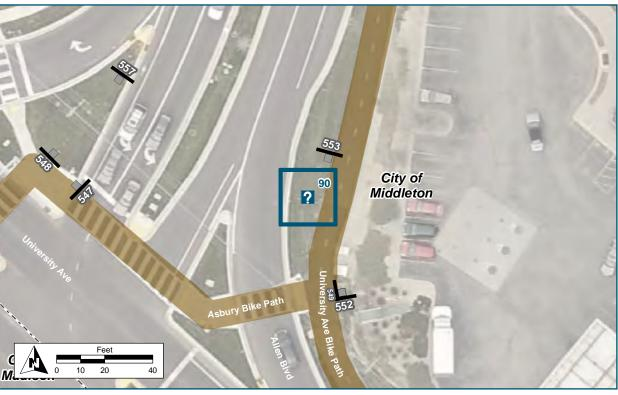
Distance from Intersection 0 ft

Placement Notes

Install facing sidewalk ramp so it is visible from porkchop refuge island.



Kiosk Map ID: 90



Location

On Allen Blvd

At North of University Ave

Installation Details

Kiosk Type Map

Jurisdiction City of MIddleton

Existing or Proposed Proposed

Sign Facing South/Southeast

Distance off Pavement 4-5 ft

Distance from Intersection 0 ft

Placement Notes

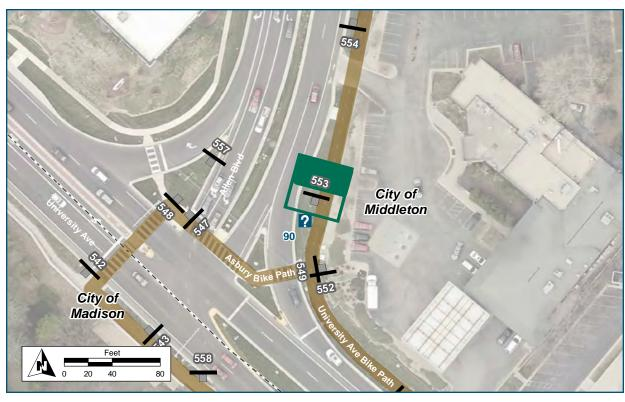
If there is not enough room to place this sign so it is northfacing, make sure the map will be oriented in "heads up" orientation in the direction the viewer is facing.





← Dwtn Madison

Dwtn Middleton/ → Old Middleton Rd Use Crosswalks



Location

On Allen Boulevard Sidepath

At North of University Avenue

Installation Details

Assembly Type Decision

Jurisdiction Dane County Highway

Post New

Other Assemblies None

Sign Facing North

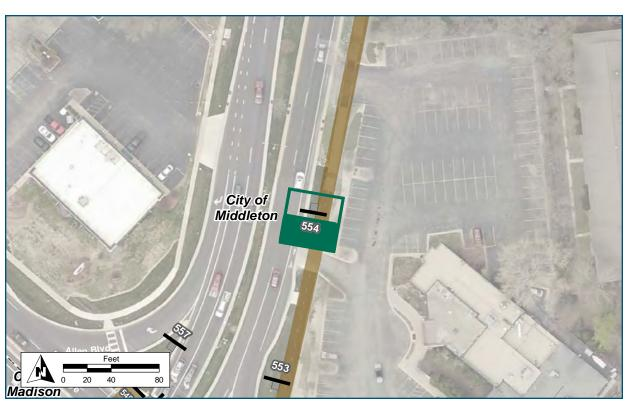
Post Distance off Pavement 3 ft from sidepath

Distance from Intersection 50 feet north of sidewalk


ramp







On Allen Boulevard Northbound At North of University Avenue Installation Details Assembly Type Confirmation Jurisdiction Dane County Highway Post New Other Assemblies None Sign Facing South Post Distance off Pavement 4 ft from sidepath Distance from Intersection 30 feet north of driveway, 200 feet north of crosswalk. Placement Notes



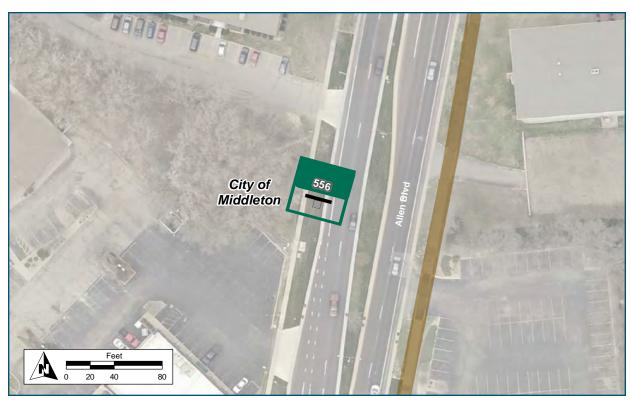


Dwtn Middleton

Asbury Path to Old Middleton Rd







Location

On Allen Boulevard SE-bound

At North of University Avenue

Installation Details

Assembly Type Decision

Jurisdiction Dane County Highway

Post New


Other Assemblies None


Sign Facing North

Post Distance off Pavement 4 ft from curb

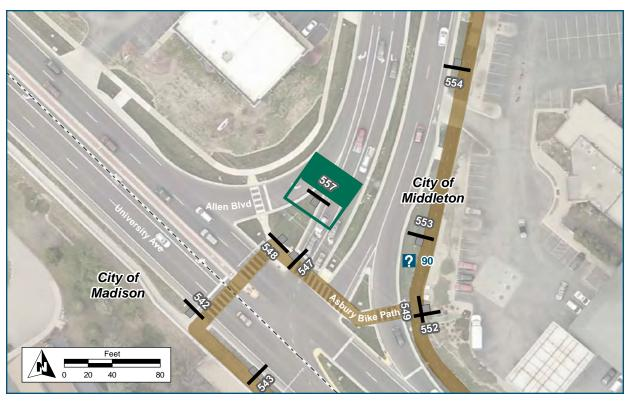
Distance from Intersection 25 feet N of "Begin Right Turn Lane" sign and 350 feet N of

intersection.





Use Crosswalk
for Sidepath



Location

On Allen Avenue SE-bound

At North of University Avenue

Installation Details

Assembly Type Decision

Jurisdiction Dane County Highway

Post New

Other Assemblies None

Sign Facing North

Post Distance off Pavement 3 ft

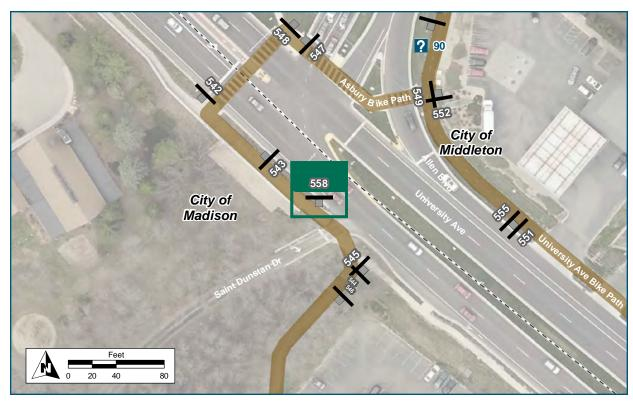
Distance from Intersection 25 feet south of northern tip

of porkchop island.



Assembly ID: 558 Asbury Path to Old Middleton Rd





Location

On University Avenue

At Northwest of Dunstan Drive

Installation Details

Assembly Type Decision

Jurisdiction Dane County Highway

Post Existing

Other Assemblies Perpendicular to existing "No

Left Turn" sign

Sign Facing North


Post Distance off Pavement 2 ft from curb

Distance from Intersection 17 ft north of St Dunstan Dr

Placement Notes

Mount on existing post facing due north, so it will be visible to bicyclists turning from the Allen Blvd bike lane.





5: Sign Schedule

Sign Schedule

The following table below lists the planned sign assemblies in order of Assembly ID number.

Assembly ID	On	At	Assembly Type	Jurisdiction	Post	Panel 1 Type	Panel 1 Content
188	University Ave Wboun	E of Whitney Way	Confirmation	Dane Co Hwy	Exist	Existing Bike Lane sign	Bike Lane
189	University Ave Wboun	E of Whitney Way	Decision	Dane Co Hwy	Exist	FB-A	Dwtn Madison + bike symbol + straight arrow
191	University Ave Wboun	N of Whitney Way	Decision	Dane Co Hwy	Exist	FB-A	Middleton + bike symbol + left arrow
192	University Ave Eboun	Whitney Way	Turn	Dane Co Hwy	Exist	FB-D	Dwtn Madison + bike symbol + left arrow
193	Whitney Way Nbound	S of University Ave	Decision	Madison	New	FB-A	Middleton + bike symbol + left arrow
194	University Ave Eboun	W of Whitney Way	Decision	Dane Co Hwy	New	Bike Lane Ends	Bike Lane Ends
195	University Ave wboun	E of Whitney Way	Confirmation	Dane Co Hwy	New	FB-D	Shorewood Hills + bike symbol + 1.2 mi
196	University Ave Wboun	W of Whitney Way	Decision	Dane Co Hwy	New	FB-A	Middleton + bike symbol + straight arrow
516	Univ Ave Sidepath	Indian HIIIs Park	Decision	Madison	New	FB-A	Spring Harbor Middle School + left arrow
517	Univ Ave Sidepath	Indian HIIIs Park	Decision	Madison	New	FB-A	Merrill Springs Rd + left arrow
518	Univ Ave Sidepath	Indian Hills Park	Decision	Madison	New	FB-A	Shorewood Hills + left arrow
519	University Ave path	SW of Craig Ave	Decision	Dane Co Hwy	New	FB-A	Middleton + bike symbol + straight arrow
520	University Ave path	Spring Harbor Dr	Decision	Dane Co Hwy	Exist	FB-A	University Ave underpass + bike symbol + straight- right-straight arrow
521	Univ Ave sidepath	N of Spring Harb Dr	Decsion	Madison	New	FB-A	University Ave underpass + right arrow
522	Univ Ave Sidepath	NW of underpass	Decision	Dane Co Hwy	New	FB-A	Dwtn Madison +bike symbol + straight arrow
523	Univ Ave Sidepath	NW of underpass	Confirmation	Dane Co Hwy	New	FB-D	Capital Ave + bike symbol + 0.4 mi

Panel 2 Type	Panel 2 Content	Panel 3 Type	Panel 3 Content	Panel 4 Type	Panel 4 Content	Panel 5 Type	Panel 5 Content
FB-D	Spring Hrbr School + bike symbol + 0.4 mi	FB-D	Dwtn Middleton + bike symbol + 2.9 mi				
FB-A	Old Middleton Rd + bike symbol + right arrow	FB-NA	Via Whitney Way				
FB-A	Dwtn Madison + bike symbol + right arrow						
FB-NA	Use crosswalk for Path					FB-A	Cresent Rd + right arrow
FB-A	Dwtn Madison + bike symbol + right arrow	FB-NA	Use Crosswalk for Path			Exist FB-A	UW Arboretum West Entrance + right arrow
FB-A	Dwtn Madison + bike symbol+ left arrow	FB-NA	Use Crosswalk for Path	FB-A/FB-NA	Old Middleton Rd + bike symbol+ right / FB-NA Via Whitney Way	FB-A	Dawley Bike Hub + right arrow + icons
FB-A	Dwtn Madison + bike symbol + 3.7 mi					FB-D	Beltline Overpass 2.7
FB-A	Old Middleton Rd + bike symbol + left arrow	FB-NA	Via Whitney Way				
FB-A	Middleton + left arrow	FB-A	Merrill Springs Rd + diagonal right arrow				
FB-A	Shorewood Hills + right arrow	FB-A	Dwtn Madison + right arrow				
FB-A	Dwtn Madison + left arrow	FB-A	Middleton + right arrow				
FB-A	University Ave underpass +bike symbol + straight-right-straight arrow	FB-A	Spring Hrbr School + bike symbol + right arrow				
FB-A	Spring Hrbr School +bike symbol + right arrow	FB-A	Lake Mendota Dr + bike symbol + right arrow				
FB-A	Spring Hrbr School + bike symbol + left arrow	FB-A	Lake Mendota Dr + bike symbol + left arrow	FB-A	University Ave underpass + bike symbol + left u-turn arrow		
FB-D	Allen Blvd + bike symbol + 1.0 mi	FB-d	Dwtn Middleton + bike symbol + 2.6 mi				

Assembly ID	On	At	Assembly Type	Jurisdiction	Post	Panel 1 Type	Panel 1 Content
526	Whitney Way Nbound	University Ave	Decision	Madison	Exist	FB-A	Middleton + bike symbol + left arrow
527	University Ave Wboun	N of Whitney Way	Decision	Dane Co Hwy	Exist	FB-A	Middleton + bike symbol + left arrow
529	Spring Harbor Dr	NE of University Ave	Decision	Madison	Exist	FB-A	Dwtn Madison + bike symbol + left arrow
530	University Ave path	SW of Craig Ave	confirmation	Dane Co Hwy	New	FB-D	Old Middleton Rd + bike symbol + 0.5 mi
531	University Ave	NW of underpass	Decision	Dane Co Hwy	New	FB-A	Lake Mendota Dr + bike symbol + right arrow
532	University Ave	SW of Spring Harbor	Decision	Dane Co Hwy	Exist	FB-A	University Ave underpass + bike symbol + u-turn arrow
533	Underpass ramp	Spring Harbor Dr	Decision	Madison	Exist	FB-A	Spring Harbor Middle School + left arrow
534	Univ Ave Sidepath	SE of Capital Ave	Decision	Dane Co Hwy	New	FB-A	Allen Blvd +bike symbol + straight arrow
535	Univ Ave Sidepath	SE of Capital Ave	Confirmation	Dane Co Hwy	New	FB-D	Spring Hrbr School + bike symbol + 0.4 mi
536	Univ Ave Sidepath	NW of Capital Ave	Confirmation	Dane Co Hwy	Exist	Existing Bike Lane	BIKE LANE
537	Univ Ave Sidepath	NW of Capital Ave	Decision	Dane Co Hwy	Exist	FB-A	Dwtn Madison + bike symbol + straight arrow
538	Capital Ave	NE of Univ Ave	Decision	Madison	New	FB-A	Old Middleton Rd + bike symbol + straight arrow
539	Capital Ave	SW of Univ Ave	Decision	Madison	Replace	FB-A	Middleton + bike symbol + straight-left arrow
540	University Ave Eboun	NW of Capital Ave	Decision	Dane Co Hwy	New	FB-A	Dwtn Madison + bike symbol + straight arrow
541	University Ave Eboun	NW of Capital Ave	Decision	Dane Co Hwy	New	FB-A	Dwtn Madison + bike symbol + straight arrow
542	University Ave Eboun	S of Allen Blvd	Decision	Dane Co Hwy	Exist	I-UN	BIKE ROUTE
543	University Ave Eboun	S of Allen Blvd	Turn	Dane Co Hwy	Exist	I-UN	BIKE ROUTE
544	Asbury Bike Path	S of University Ave	Decision	Madison	New	FB-NA	Use Crosswalks for University Ave Sidepah
545	Asbury Bike path	S of University Ave	Decision	Madison	New	FB-A	Old Middleton Rd + bike symbol + right arrow

Panel 2 Type	Panel 2 Content	Panel 3 Type	Panel 3 Content	Panel 4 Type	Panel 4 Content	Panel 5 Type	Panel 5 Content
FB-A	Dwtn Msn + bike symbol + right arrow	FB-NA	Use Crosswalk for Path				
FB-A	Dwtn Msn + bike symbol + right arrow						
FB-A	Middleton + bike symbol + right arrow						
FB-D	Shorewood Hills + bike symbol + 1.5 mi	FB-D	Dwtn Madison + bike symbol + 4.1 mi				
FB-A	Spring Hrbr School + bike symbol + right arrow	FB-NA	Access Underpass at Crosswalk + right arrow				
FB-A	Lake Mendota Dr + left arrow	FB-A	Dwtn Madison + right- straight arrow				
FB-A	Middleton + bike symbol + straight arrow						
FB-D	Shorewood Hills + bike symbol + 2.0 mi	FB-D	Dwtn Madison + bike symbol + 4.5 mi				
FB-D	Allen Blvd + bike symbol + 0.5 mi	FB-D	Dwtn Middleton + bike symbol + 2.2 mi				
FB-A	Lake Mendota Dr + bike symbol + left arrow	FB-A	Old Middleton Rd + right arrow	FB-NA	Via Capital Ave		
FB-A	Dwtn Madison + bike symbol + left arrow	FB-A	Middleton + bike symbol + right arrow				
FB-A	Dwtn Madison + bike symbol + straight-right arrow	FB-NA	Access Sidepath by Crossing University Ave				
FB-A	Old Middleton Rd +bike symbol + right arrow	FB-NA	Via Capital Ave				
FB-A	Old Middleton Rd + bike symbol + right arrow	FB-NA	Via Capital Ave				
FB-A	Old Middleton Rd + left arrow	FB-A	Dwtn Middleton + left arrow				
AR	Right arrow	FB-NA	Use crosswalks			FB-D	Dunn's Marsh Bike Roundabout 2.0 mi
FB-A	Allen Blvd + left arrow	FB-NA	Lakeview Community Pk + left arrow			FB-A	Jenni & Kyle Preserve +shelter hiking+ left arrow
FB-A	Dwtn Middleton + bike symbol + right arrow					FB-D	Dwtn Madison 3.5 mi

Assembly ID	On	At	Assembly Type	Jurisdiction	Post	Panel 1 Type	Panel 1 Content
546	Asbury bike path	S of University Ave	Confirmation	Madison	New	FB-D	Old Middleton Rd 0.1 mi
547	Allen Blvd SEBound	N of University Ave	Turn	Dane Co Hwy	Exist	FB-A	Old Middleton Rd + bike symbol + left arrow
548	Allen Blvd SEBound	N of University Ave	Turn	Dane Co Hwy	New	FB-A	University Ave Sidepath + bike symbol + right arrow
549	University sidepath	NE of Allen Blvd	Decision	Dane Co Hwy	New	I-UN	BIKE ROUTE
550	University Ave Wboun	SE of Overlook Pass	Decision	Dane Co Hwy	New	FB-A	Dwtn Middleton + bike symbol + straight left arrow
551	University Ave Wboun	SE of Allen Blvd	Decision	Dane Co Hwy	New	FB-A	Dwtn Middleton +bike symbol+ straight-left arrow
552	University sidepath	NE of Allen Blvd	Decision	Dane Co Hwy	New	FB-A	Dwtn Middleton +bike symbol+ left arrow
553	Allen Blvd Sidepath	N of University Ave	Decision	Dane Co Hwy	New	I-UN	BIKE ROUTE
554	Allen Blvd Nbound	N of University Ave	Confirmation	Dane Co Hwy	New	FB-D	Marshall Park +bike symbol + 0.3 mi
555	University Ave	SE of Allen Blvd	Confirmation	Dane Co Hwy	New	FB-D	Capital Ave + bike symbol + 0.5 mi
556	Allen Blvd SEbound	N of University Ave	Decision	Dane Co Hwy	New	FB-A	Dwtn Middleton + bike symbol + straight arrow
557	Allen Blvd SEbound	N of University Ave	Decision	Dane Co Hwy	New	FB-A	Dwtn Middleton + bike symbol + straight arrow
558	University Ave	NW of St Dunstan Dr	Decision	Dane Co Hwy	Exist	FB-A	Asbury Path to Old Middleton Rd + bike symbol + diagonal left
560	University Ave	SW of Capital Ave	Decision	Dane Co Hwy	New	FB-A	Middleton + bike symbol + left arrow
651	Asbury Bike Path	N of Old Middleton Rd	Decision	Madison	New	FB-A	Old Sauk Rd + straight arrow

Panel 2 Type	Panel 2 Content	Panel 3 Type	Panel 3 Content	Panel 4 Type	Panel 4 Content	Panel 5 Type	Panel 5 Content
FB-D	Stonefield Rd 0.2 mi	FB-D	Dwtn Middleton 1.6 mi			FB-A	Jenni & Kyle Preserve + shelter hiking + right arrow
FB-A	Dwtn Middleton + bike symbol + left arrow						
FB-A	Lakeview Community Pk + right-straight arrow			FB-NA	Via Allen Blvd or sidepath		
FB-A	Marshall Park + left arrow	FB-A	Lakeview Community Pk + left arrow	FB-A	Dwtn Madison + right arrow		
FB-NA	Use Sidepath and Crosswalks	FB-A	Allen Blvd +bike symbol+ right arrow				
FB-NA	Use Crosswalks	FB-A	Lakeview Pk + bike symbol + right arrow				
FB-NA	Via Old Middleton Rd						
FB-A	Dwtn Madison + left arrow	FB-A	Dwtn Middleton/Old Middleton Rd + right arrow	FB-NA	Use Crosswalks		
FB-D	Lakeview Park +bike symbol + 0.5 mi	FB-D	Century Ave + bike symbol + 1.0 mi				
FB-D	Lake Mendota Dr + bike symbol + 0.8 mi	FB-D	Dwtn Madison + bike symbol + 5.0 mi				
FB-NA	Asbury Path to Old Middleton Rd	FB-A	Dwtn Madison +bike+ left arrow				
FB-NA	Via Asbury Path	FB-A	Dwtn Madison + bike symbol + left arrow	FB-NA	Use Crosswalk for Sidepath		
FB-A	Dwtn Middleton + bike symbol + diagonal left						
FB-A	Dwtn Madison + bike symbol + right arrow						
FB-NA	Via Stonefield Rd	FB-A	Hilldale Mall + left arrow	FB-A	Dwtn Middleton + right arrow		

Kiosk Schedule

The following table below lists the planned kiosk assemblies in order of Kiosk ID number.

Kiosk ID	On	At	Kiosk Type	Jurisdiction	Existing or Proposed	Other Amenities	Sign Facing	Placement Notes
90	Allen Blvd	North of University Ave	Мар	City of Middleton	Proposed		South/ Southeast	If there is not enough room to place this sign so it is north-facing, make sure the map will be oriented in "heads up" orientation in the direction the viewer is facing.

THIS PAGE INTENTIONALLY LEFT BLANK

