

Parks & Open Space Plan Update 2024-2029 Walking Iron Trail Update

January 17, 2023 – Wisconsin Heights High School



Dane County Parks Welcome



Joleen Stinson Parks Director



Dane County Parks Planning and Development Team



Chris JamesPark Planning Manager



Lindsay Koehnke Landscape Architect



Dan SchmittLandscape Architect



Alex DeSmidtSenior Landscape Architect



Jeff PreyLTE Park Planner

Meeting Information

- Press Release Sent Out January 8th
- Stakeholder E-vite January 8th
- Posted to Dane County Parks Events Page
- Public Information Meeting, <u>Not</u> a Public Hearing
- Not a Park Commission Meeting, No Action Items or Official Business
- Hybrid Meeting-Virtual and In-Person Options
- Two Presentations, Each Followed With Opportunity for Virtual Attendees to Provide Chat Comments/Questions
- Welcome Comments by Mail, Phone, Voice
- Email Preferred if Possible.



Parks and Open Space Plan Update Agenda

- Dane County Parks Overview
- Parks and Open Space Overview
- Planning Process and Schedule
- Current POSP Topics
- Demographics/Recreation Trends Overview
- Current Western Dane County Projects
- How to Provide Plan Input



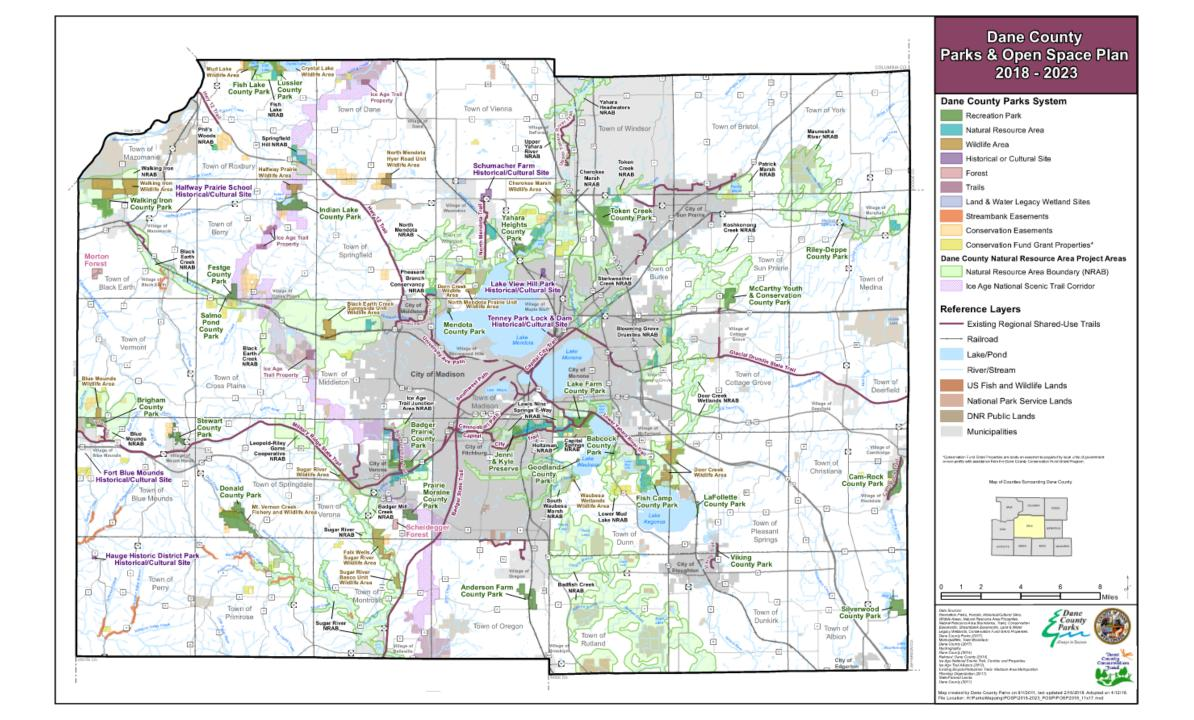


Dane County Parks Overview


Dane County Parks Welcomes over 4 million visitors annually and manage over 18,000 acres of land!

- 25 Recreation Parks (including 8 Dog Parks)
- 20 Wildlife Areas
- 14 Natural Resource Areas
- 4 Historical or Cultural Sites
- 2 Forests
- Over 100 miles of trails (bike, equestrian, & cross-country ski)
- Over 3,000 acres of conservation & streambank easements
- 5 campgrounds & multiple adult & youth group camp sites
- Lussier Family Heritage Center





Parks and Open Space Plan Overview





What is the Parks and Open Space Plan?

- First plan was completed in 1970
 - 9th update in 45 years
- Provide common vision for park, recreation, and resource protection initiatives, county-wide
- Provide a 'check-in' opportunity for Dane County Parks to interact with Partners/Public/Stakeholders
- Stewardship grant eligibility
 - Must be updated every 5 years







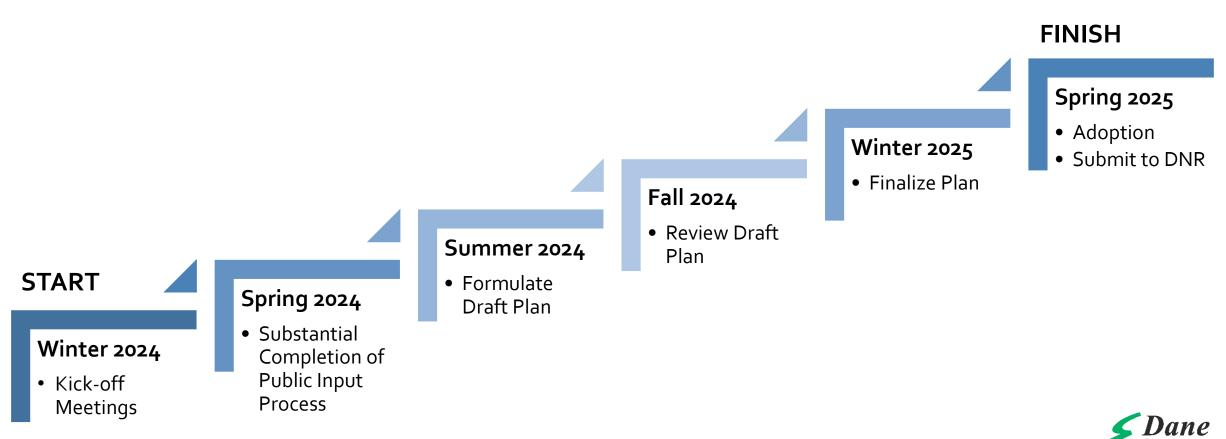
What the Plan is NOT...

- A Land Use Plan or Zoning tool
 - Unless a local unit of government adopts it
- A trail development plan
- A park development plan



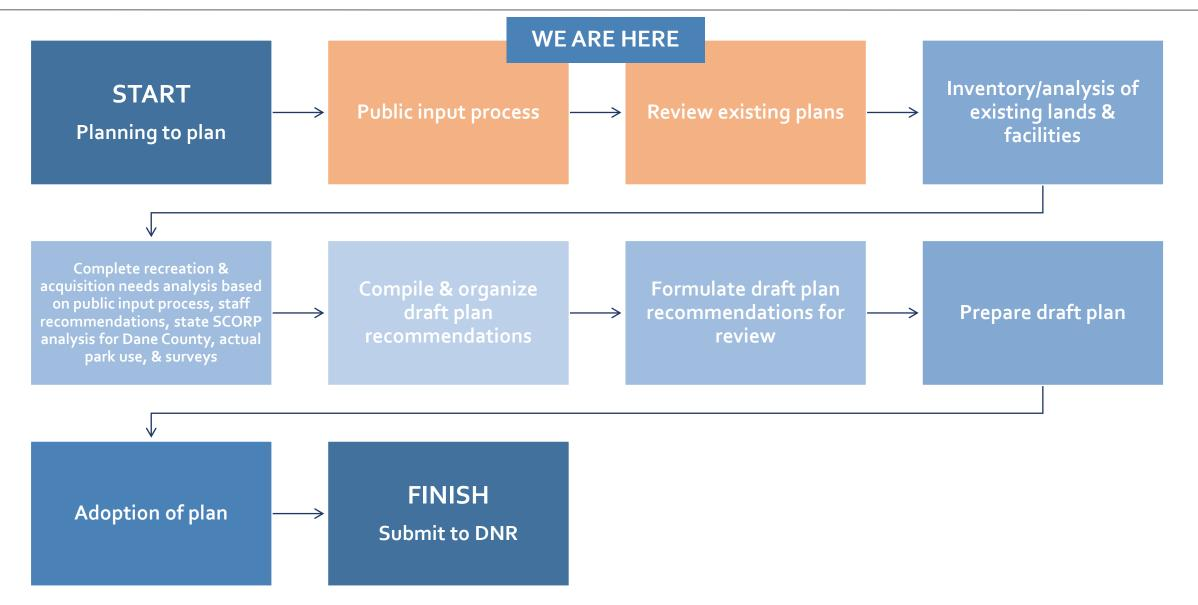


Planning Process Milestones





Planning Process



Current Plan Update Status

COMPLETED

Demographics

IN PROCESS

- Public Input
- Land & Facility Inventory
- Accomplishments
- Recreation Needs Analysis
- Park Program Areas
- Current Topics









Overall...The 2018-2023 Dane County
Parks and Open Space Plan is still
actively being implemented and the
majority of the plan recommendations
will continue to be valid

Current Park Topics

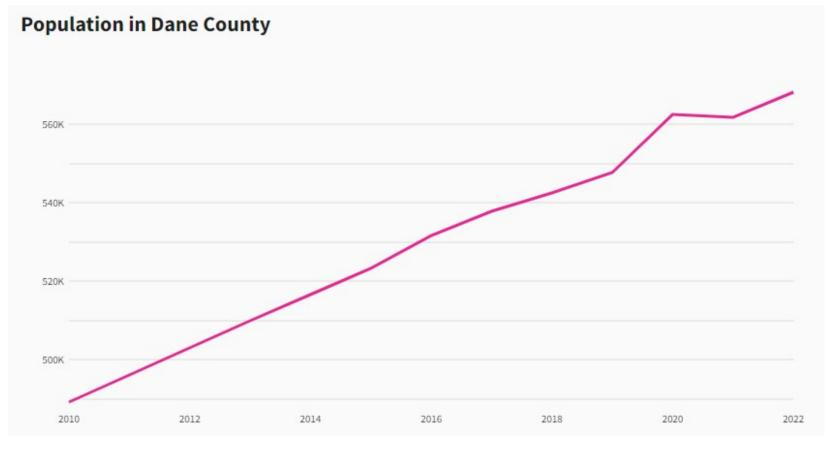
- Climate change impacts on parks & recreation
- Cultural resource preservation policies
- Parks & LWRD land management coordination
- Regional trail project priorities
- Improving accessibility and inclusivity
- Stream restoration projects
- Land restoration projects
- Carbon sequestration and parks
- Renewable and green energy
- Pandemic impacts on Parks & Recreation



Demographics - Population

Dane County is the second fastest growing county in the state.

- Dane County makes up 10% of Wisconsin's population
- The population has grown 16.1% from 2010 to 2022





Source: USA Facts

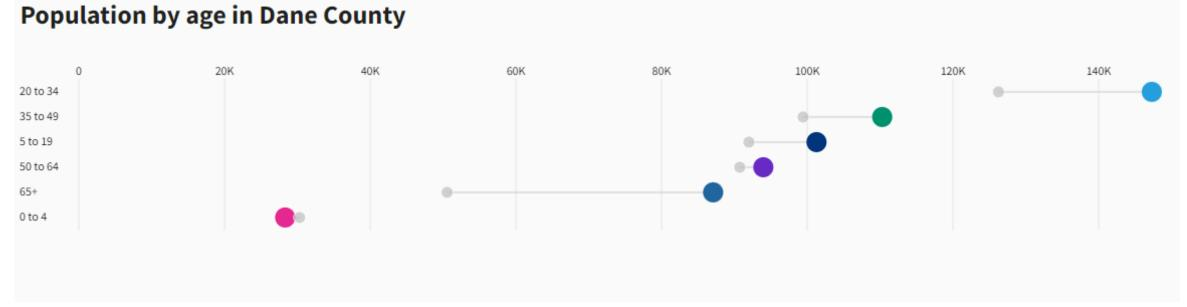
Demographics - Age

The 65+ resident age group is increasing

- The share of the population increased from 10.3% in 2010 to 15.3% in 2022
- Up 72.2% from 2010-2022 among the age range

The o-4 resident age group is decreasing

- The share of the population decreased from 6.2% in 2010 to 5% in 2022
- Dropped 6.5% from 2010-2022 among the age range



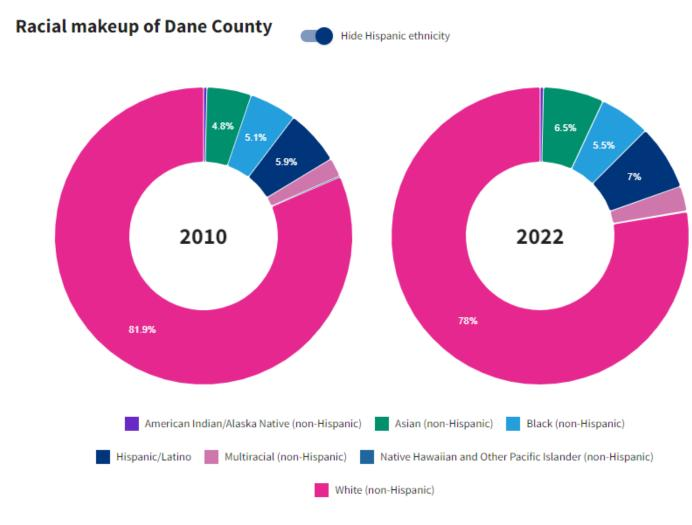
Source: USA Facts

Demographics – Race/Ethnicity

It is important to understand the race and ethnicity demographics within Dane County to effectively plan parks that are equitable and inclusive to all residents.

- Diversity increased from 2010 to 2022
- Asian population grew the most with a 1.7% increase





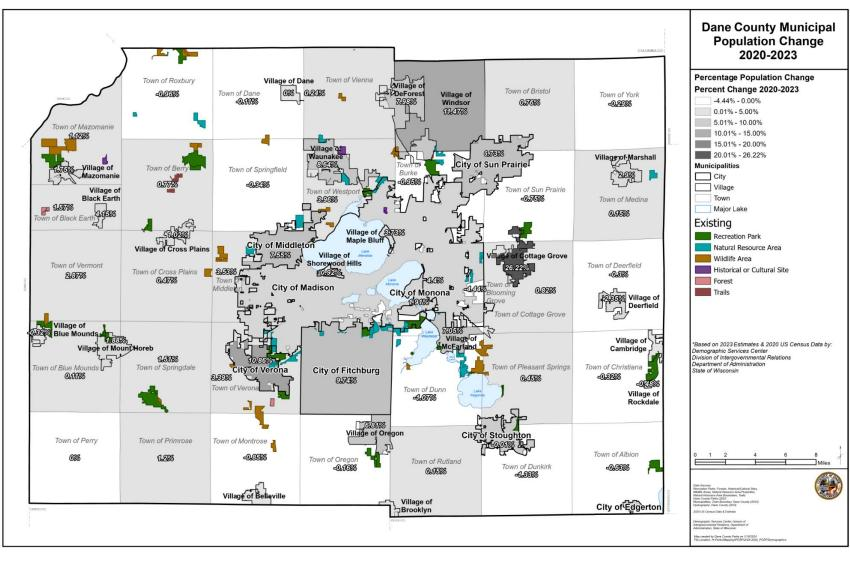
Source: USA Facts

Dane Co. 2020-2023 Percentage Population Growth

Top ten largest gains, 2020 (census) – 2023 (estimate)

1.	Village of Cottage Grove	26.22%
2.	Village of Windsor	11.47%
3.	City of Verona	10.86%
4.	City of Fitchburg	9.74%
5.	Village of Waunakee	8.64%
6.	Village of DeForest	7.98%
7.	City of Middleton	7.55%
8.	Village of McFarland	7.05%
9.	Village of Oregon	6.81%
10.	City of Sun Prairie	6.73%





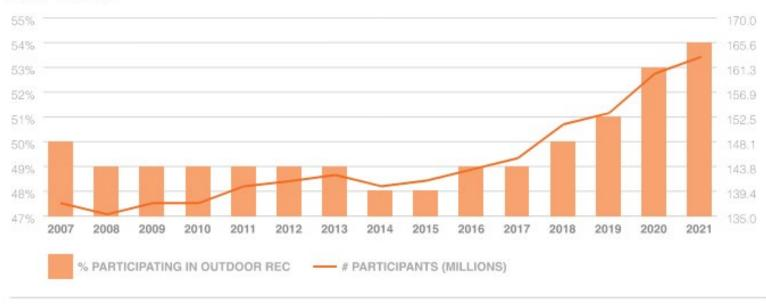
^{*} Created by Dane County based on 2020 US Census and 2023 Estimate

Current Recreation Trends - Growth

 Pandemic increased new and returning outdoor participants by 26% - 2021 had the highest ever recorded.

OUTDOOR PARTICIPATION GROWTH TRENDS





Source: NRPA – 2022 Outdoor Participation Trends Report

Current Recreation Trends - National

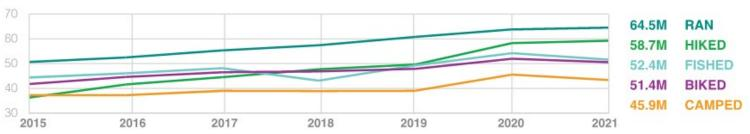
INTEREST LEVEL OF OUTDOOR ACTIVITIES BY RACE/ETHNICITY

INTEREST LEVEL	ASIAN/PACIFIC ISLANDER PERSONS	AFRICAN AMERICAN/BLACK PERSONS	HISPANIC/ LATINX PERSONS	WHITE PERSONS
1	23.8%	15.4%	20.8%	22%
2	22.3%	11.8%	17.9%	18.7%
3	16.7%	10.8%	17%	17.7%
4	17.7%	7.2%	15.7%	16.9%
5	9.8%	6.3%	13.8%	15.4%



TOP FIVE OUTDOOR ACTIVITIES (MILLIONS OF PARTICIPANTS)





Source: NRPA – 2022 Outdoor Participation Trends Report



Current Recreation Trends – Dane County

Walking	48.1%
Dog Orientated (Parks)	43.1%
Swimming	40.0%
Running	27.5%
Beach	25.6%
Backpack Hiking	22.6%
Hiking	21.9%
Bicycling	18.0%
Visit Zoo	17.4%
Basketball	16.6%
Fishing	16.5%

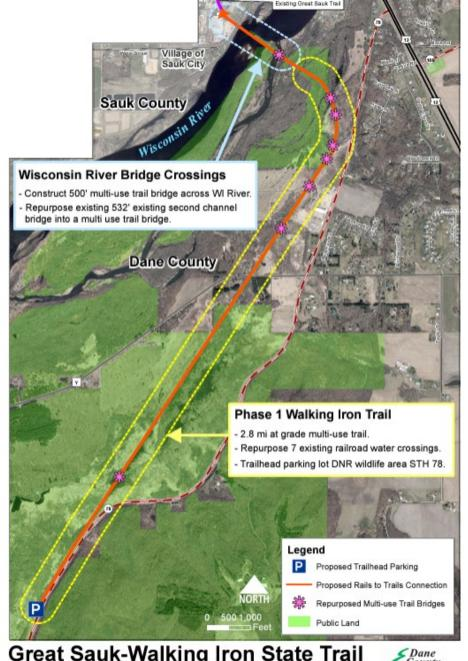


Source: MRI-Simmons Survey of the American Consumer

Great Sauk – Walking Iron Trail – Rails to Trails Conversion

- Dane County and Sauk County are working on design and engineering to construct an approximate 500' multi-use trail bridge over the Wisconsin River and conversion of nearly 3 miles of railroad track into a multi-use trail from the Wisconsin River to the existing WI DNR parking lot on STH 78
- https://lwrd.countyofdane.com/CurrentProjects
 /Detail/Great-Sauk-Walking-Iron-Rails-toTrails-Conversion



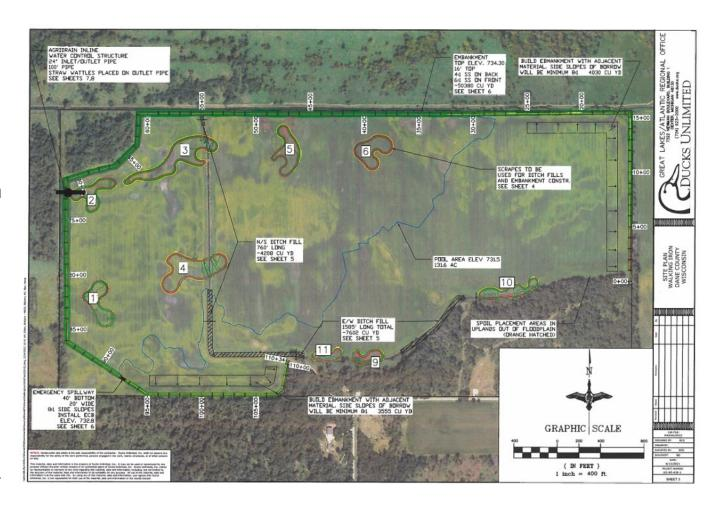


Great Sauk-Walking Iron State Trail Proposed Rail Trail Conversion



Walking Iron Wildlife Area – Wetland Restoration

- Dane County Parks partnered with Ducks
 Unlimited and the US Fish & Wildlife Service on a ~ 300-acre wetland and prairie restoration
- The project includes the creation of several waterfowl habitat areas
- Water control structures will control water elevations within the project area
- Site is seeded with native prairie and wetland plants
- https://lwrd.countyofdane.com/CurrentProject s/Detail/Walking-Iron-Wildlife-Area-Wetland-Restoration





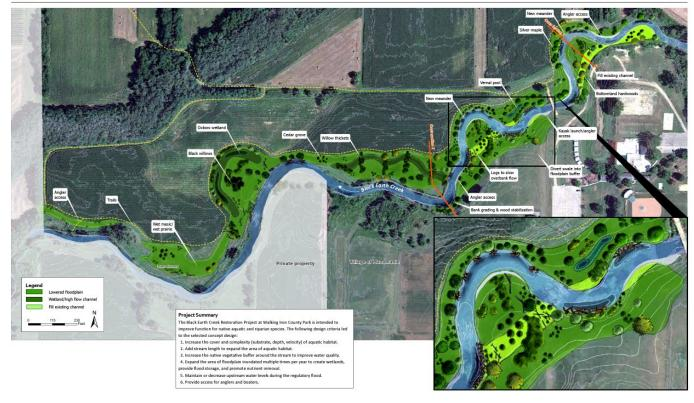
Black Earth Creek – Stream Restoration

- Improvements along 4,000 feet of Black Earth Creek to enhance public access and recreation, protect water quality, improve fish and wildlife habitat, and attenuate flooding
- Improvements include: canoe/kayak launch, angler access points, stormwater controls, hiking trails, streambank stabilization, fish habitat practices, and increased flood storage
- https://lwrd.countyofdane.com/CurrentProje cts/Detail/Black-Earth-Creek-Stream-Restoration



Black Earth Creek Restoration at Walking Iron County Park - Concept Design

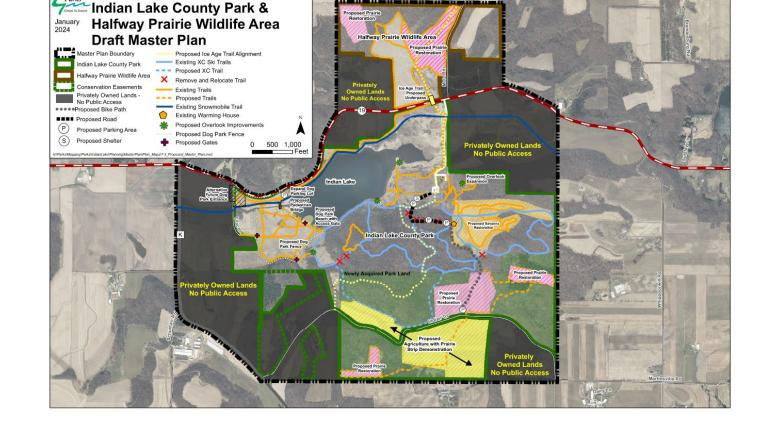






Indian Lake County Park & Halfway Prairie Wildlife Area Master Plan

- Planning for the future land management and park development recommendations
- Master plan recommendations include accessibility improvements, trail expansion, shelter, parking, dog park fencing, and prairie restoration
- https://www.danecountyparks.com/prope rtyplan/detail/Indian-Lake-Halfway-Prairie



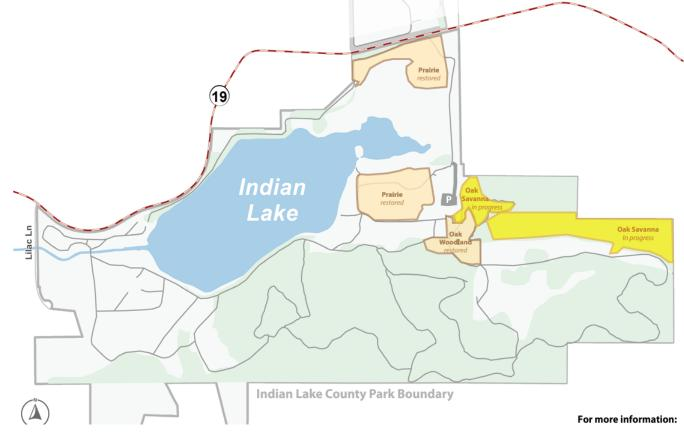
County Map 7-3 Proposed Master Plan



Indian Lake County Park – Oak Savanna Restoration

- Dane County Parks and Friends of Indian Lake are working to restore the oak savanna that once dominated the area
- Savannas are characterized by scattered oak trees covering 10-50% of the site and an understory of prairie mixed with shade tolerant plants
- To date, approximately 20 acres of prairie and 6 acres of oak woodland have been restored at the park
- https://lwrd.countyofdane.com/CurrentProjects /Detail/IndianLakeRestoration







Indian Lake County Park – Prairie Strips

- Dane County is partnering with Sand County
 Foundation to develop a plan for prairie strip
 implementation on existing agricultural fields
 south of Indian Trail as a demonstration site
- The strips use deep roots of native prairie plants in an agricultural setting to help reduce nutrient losses to water bodies, infiltrate water, and minimize soil runoff during rain events
- Provide habitat for pollinators and wildlife
- https://lwrd.countyofdane.com/CurrentProjects/
 Detail/Indian-Lake-County-Park-Prairie-Strips



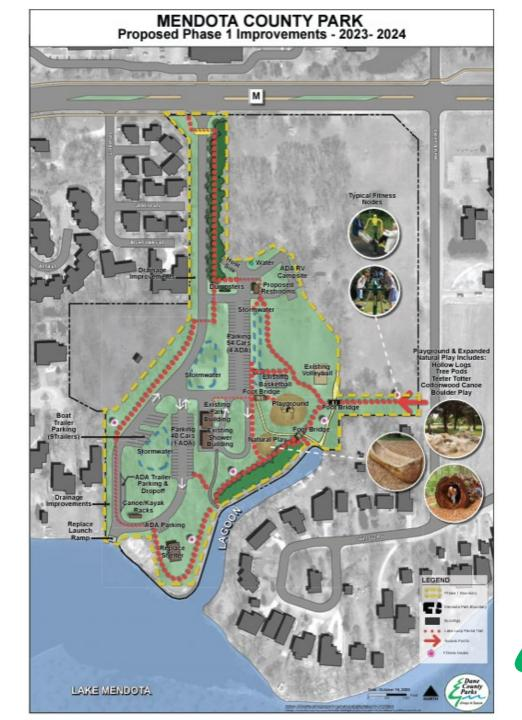






Mendota County Park Improvements

- In August 2022, the Foundation for Dane
 County Parks accepted a philanthropic gift of
 \$1.5 million dollars from the William L. Ragatz
 Trust, Thomas R. Ragatz, and Erik D. Ragatz
 (Ragatz Family) to implement the following
 recommendations:
 - Replacement of the existing park shelter and associated parking/paths
 - Parking lot lighting
 - Replacement of the playground with an inclusive playground
 - New paved walking trail with benches and fitness nodes
 - https://lwrd.countyofdane.com/CurrentProjects/
 Detail/Mendota-County-Park-Improvements





Prairie Moraine County Park - Restoration

- Dane County Parks have been working to restore 3 primary natural resource communities – prairie, oak savanna, and oak woodland
- Invasive/aggressive species has diminished the use of the area where dogs can safely run, blocked views of geologic features, and crowded native vegetation
- Benefits include water infiltration, pollinator habitat, and diverse landscape
- https://lwrd.countyofdane.com/CurrentProj ects/Detail/Prairie-Moraine-Restoration

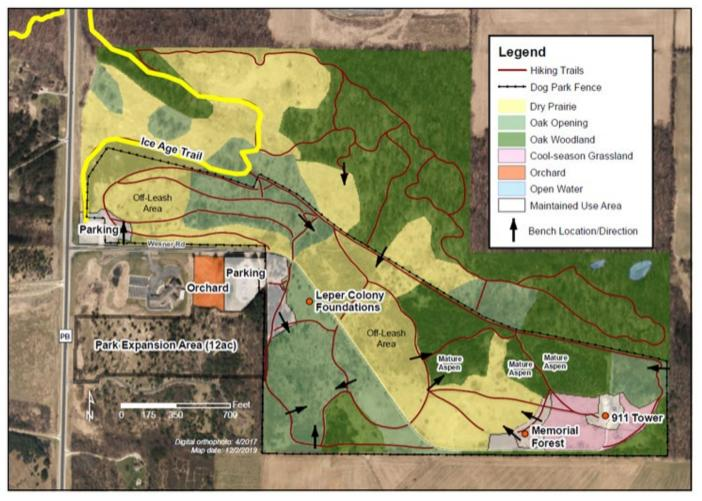


Figure 1. Target Vegetation Community Types at Prairie Moraine County Park



What You Need to Know

- Dane County is the Second Largest and Fastest Growing Counties
- Dane County Parks is the Largest Metro County Park System In WI
- Fastest Growth Areas Continue to Be Northeast Area of the County
- Overall Population Continues Trending Toward Older
- Walking, Running, Hiking, Biking, Fishing Continue to Be Some of Most Popular Outdoor Past Times Nationally and Locally



How You Can Provide Feedback on the 2024-2029 Dane County POSP

- Email written comments
- Take the survey (Available Feb. 1st)
 - https://www.danecountyparks.com/openspaceplan







Contact Information

CHRIS JAMES

PARK PLANNING MANAGER

PHONE:

(608) 235-2252

EMAIL:

james@countyofdane.com

WEBSITE:

danecountyparks.com

Join us!







